

Figure 2 Existing Land Use

September 2005





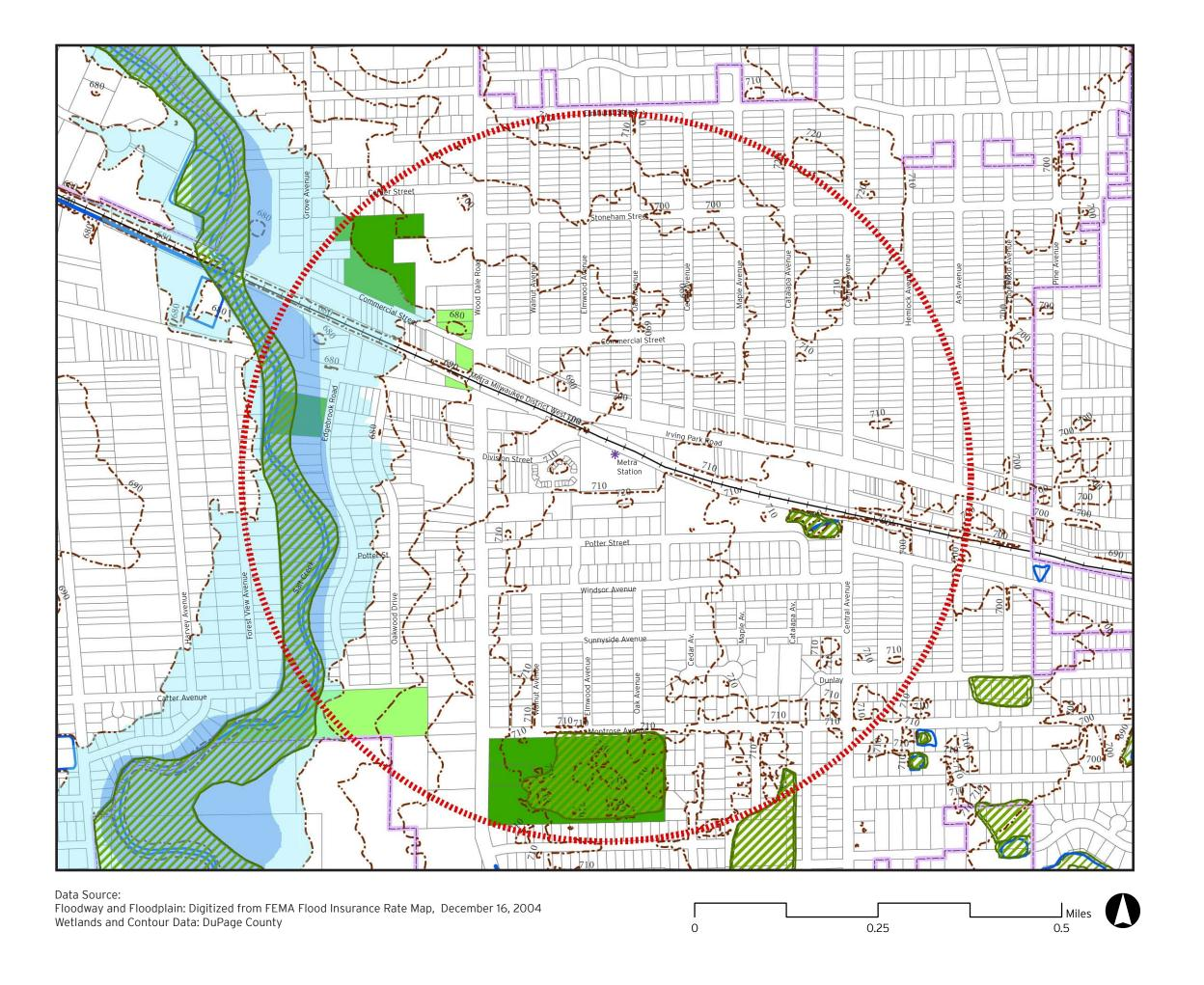
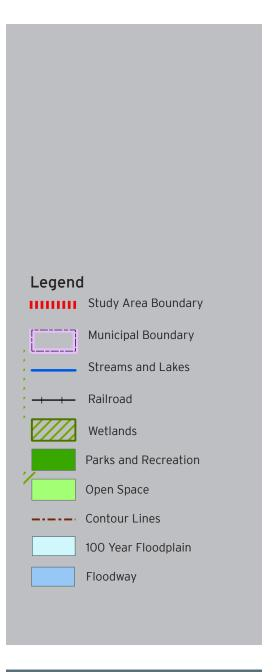


Figure 3 Environmental Features

September 2005





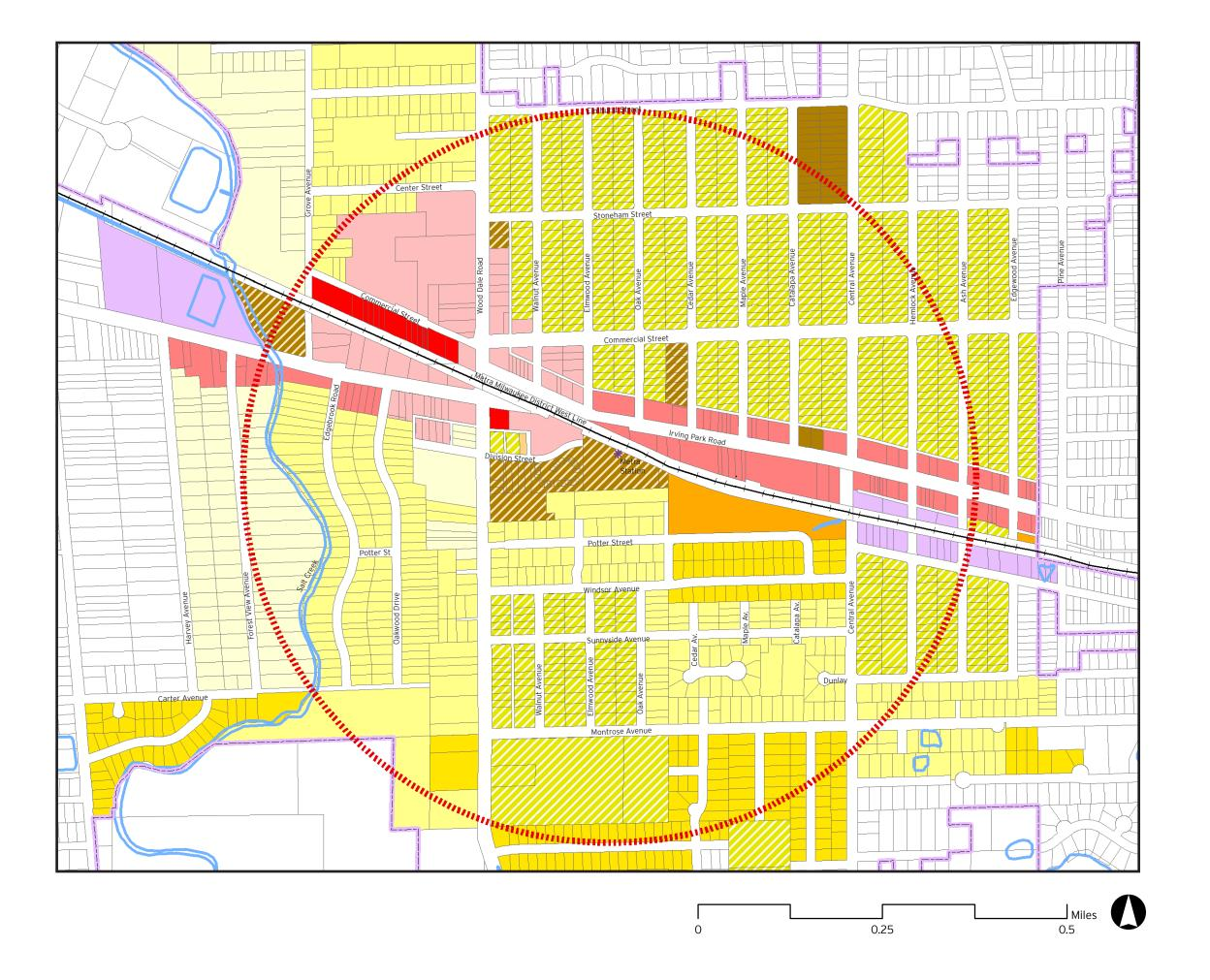
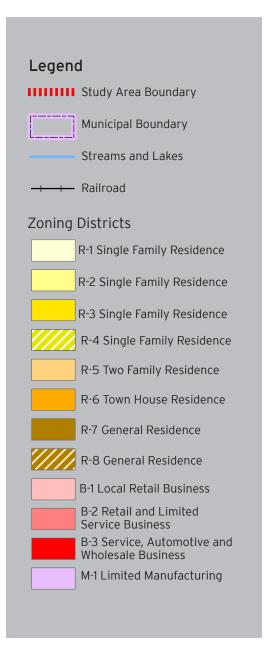


Figure 4 Existing Zoning

September 2005





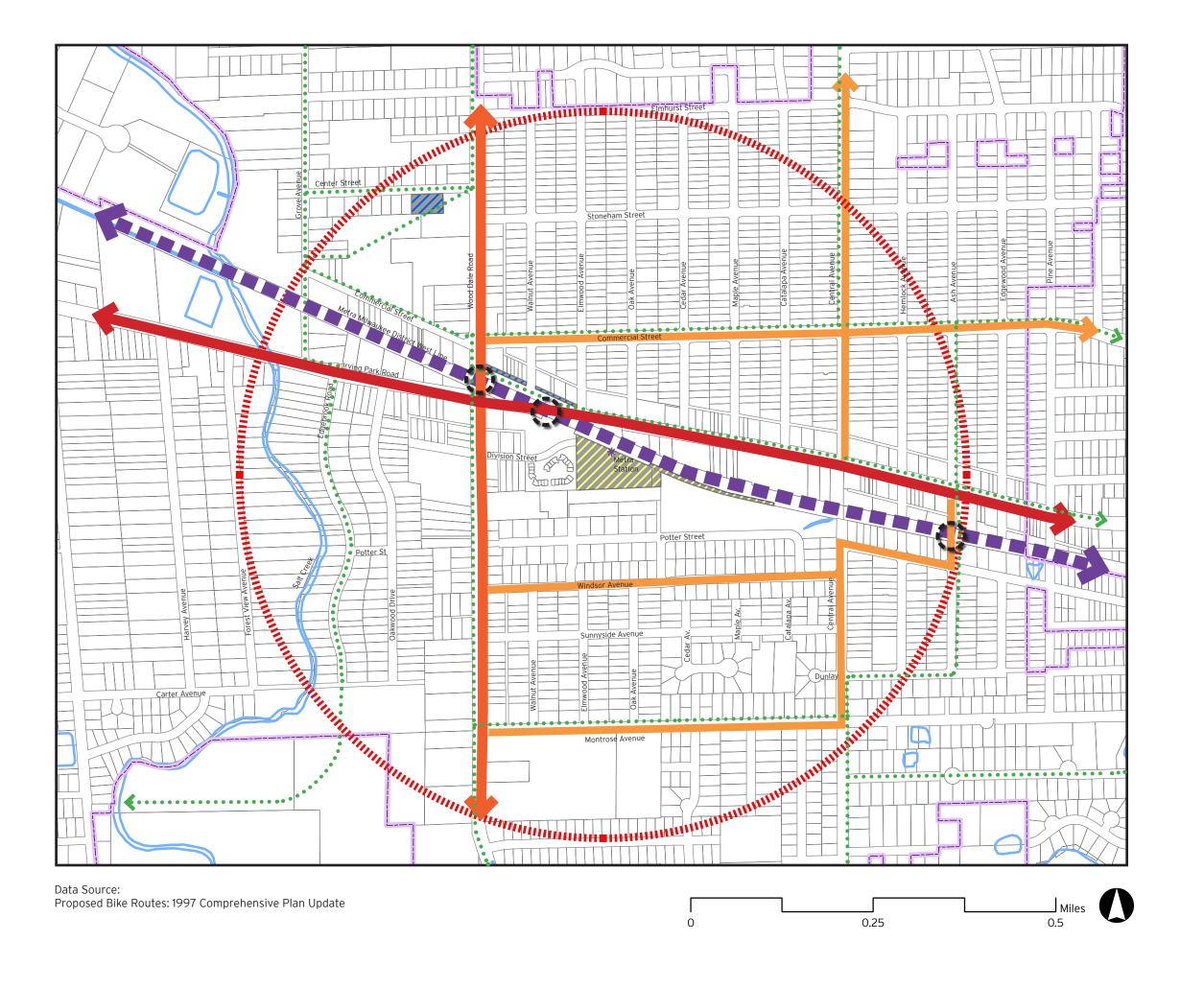


Figure 5 Existing Access and Circulation

September 2005

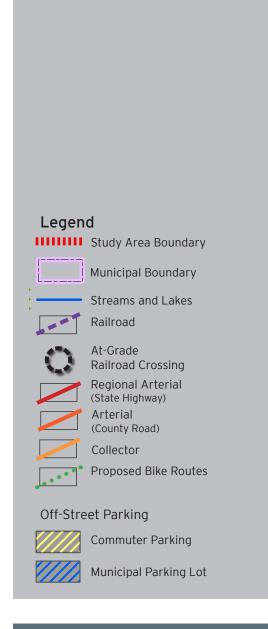






Figure 6 Planning Opportunities

September 2005





Workshop Base Map

September 2005

