



CTA Bus Slow Zone Study Final Project Report CTA Route #79 79th Street

Prepared for: Chicago Transit Authority Chicago Department of Transportation

> By: Stanley Consultants Inc. EJM Engineering Inc.

> > Final June 2018

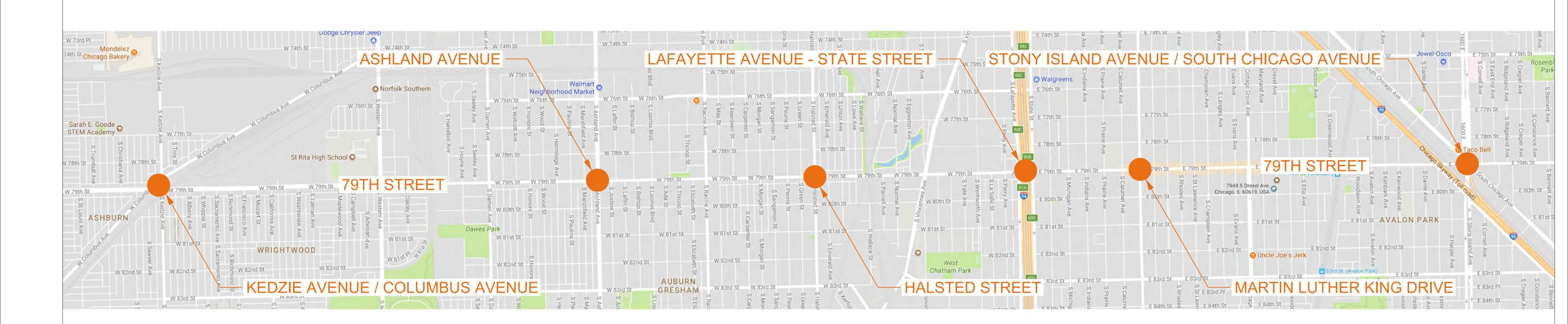
Index of Exhibits

Exhibit A	Project Location Map
Exhibit B	CTA Bus Route Map
Exhibit C	Physical Characteristics
Exhibit D	Travel Characteristics
Exhibit E	Existing Landuse
Exhibit F	Existing Traffic Volumes
Exhibit G	Proposed Traffic Volumes
Exhibit H	Improvement Recommendations – Kedzie Avenue and Columbus Avenue
Exhibit I	Improvement Recommendations – Ashland Avenue
Exhibit J	Improvement Recommendations – Halsted Street
Exhibit K	Improvement Recommendations – Red Line Station
Exhibit L	Improvement Recommendations – Martin Luther King Drive
Exhibit M	Improvement Recommendations – Stony Island Avenue
Exhibit N	Intersection Level of Service

EXHIBIT A – Project Location Map



79TH STREET



CADD B2-R3 (C) STANLEY CONSULTAN



EXHIBIT A

CHICAGO TRANSIT AUTHORITY CHICAGO DEPARTMENT OF TRANSPORATION

CTA BUS SLOW ZONES PROJECT LOCATION MAP

EXHIBIT B – CTA Training Map

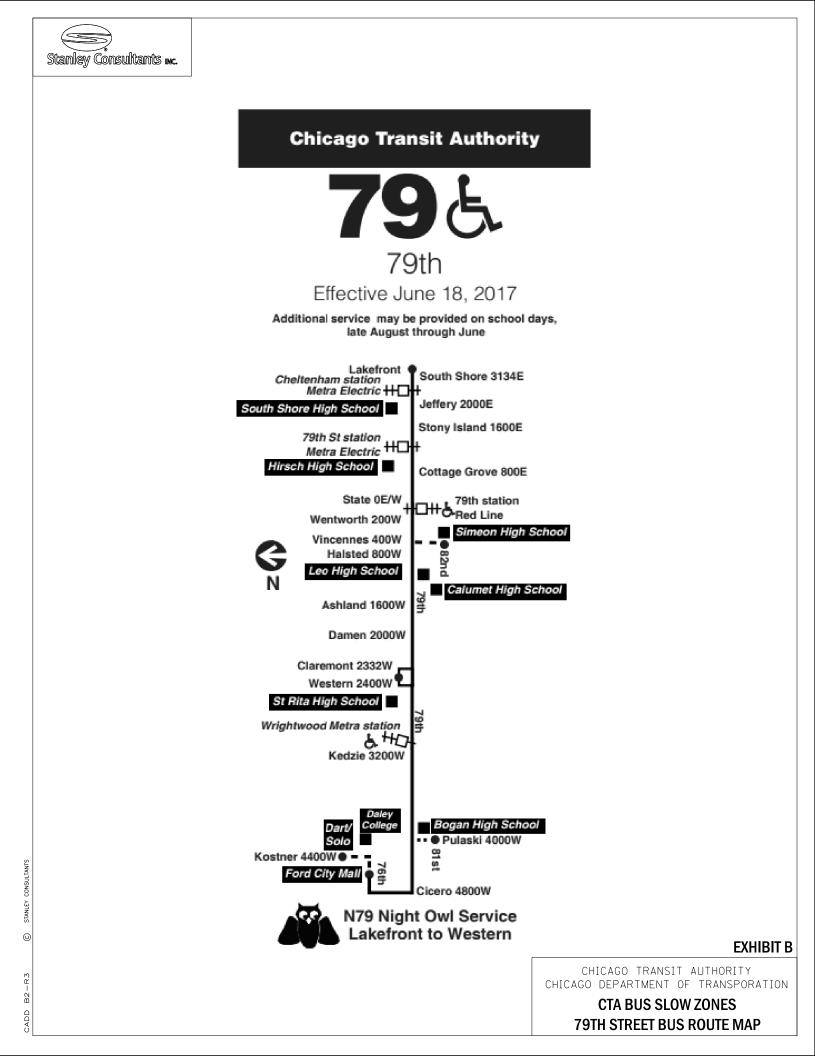
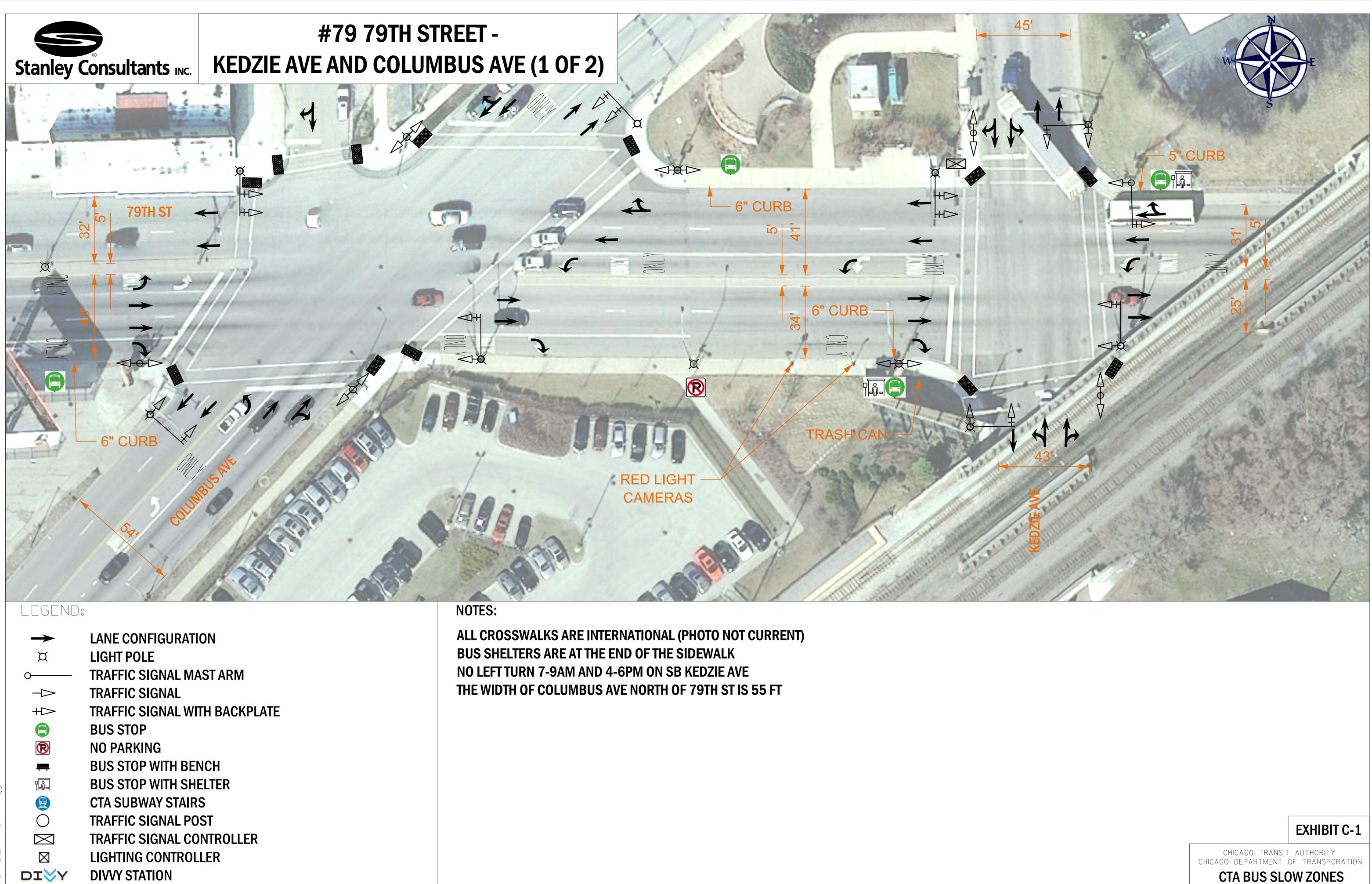


EXHIBIT C – Physical Characteristics



 \bigcirc A D D A

DETECTABLE WARNING AT PEDESTRIAN CROSSING

PHYSICAL CHARACTERISTICS





LANE CONFIGURATION	
LIGHT POLE	
TRAFFIC SIGNAL MAST ARM	
TRAFFIC SIGNAL	
TRAFFIC SIGNAL WITH BACKPLATE	
BUS STOP	
NO PARKING	
BUS STOP WITH BENCH	
BUS STOP WITH SHELTER	
CTA SUBWAY STAIRS	
TRAFFIC SIGNAL POST	
TRAFFIC SIGNAL CONTROLLER	
LIGHTING CONTROLLER	
DIVVY STATION	
DETECTABLE WARNING AT PEDESTRIAN CROSSING	
_	LIGHT POLE TRAFFIC SIGNAL MAST ARM TRAFFIC SIGNAL TRAFFIC SIGNAL WITH BACKPLATE BUS STOP NO PARKING BUS STOP WITH BENCH BUS STOP WITH SHELTER CTA SUBWAY STAIRS TRAFFIC SIGNAL POST TRAFFIC SIGNAL CONTROLLER LIGHTING CONTROLLER DIVVY STATION

ALL CROSSWALKS ARE INTERNATIONAL (PHOTO NOT CURRENT)

EXHIBIT C-2

CHICAGO TRANSIT AUTHORITY CHICAGO DEPARTMENT OF TRANSPORATION



LIGHT POLE

BUS STOP

NO PARKING

TRAFFIC SIGNAL

TRAFFIC SIGNAL MAST ARM

BUS STOP WITH BENCH

CTA SUBWAY STAIRS

TRAFFIC SIGNAL POST

LIGHTING CONTROLLER

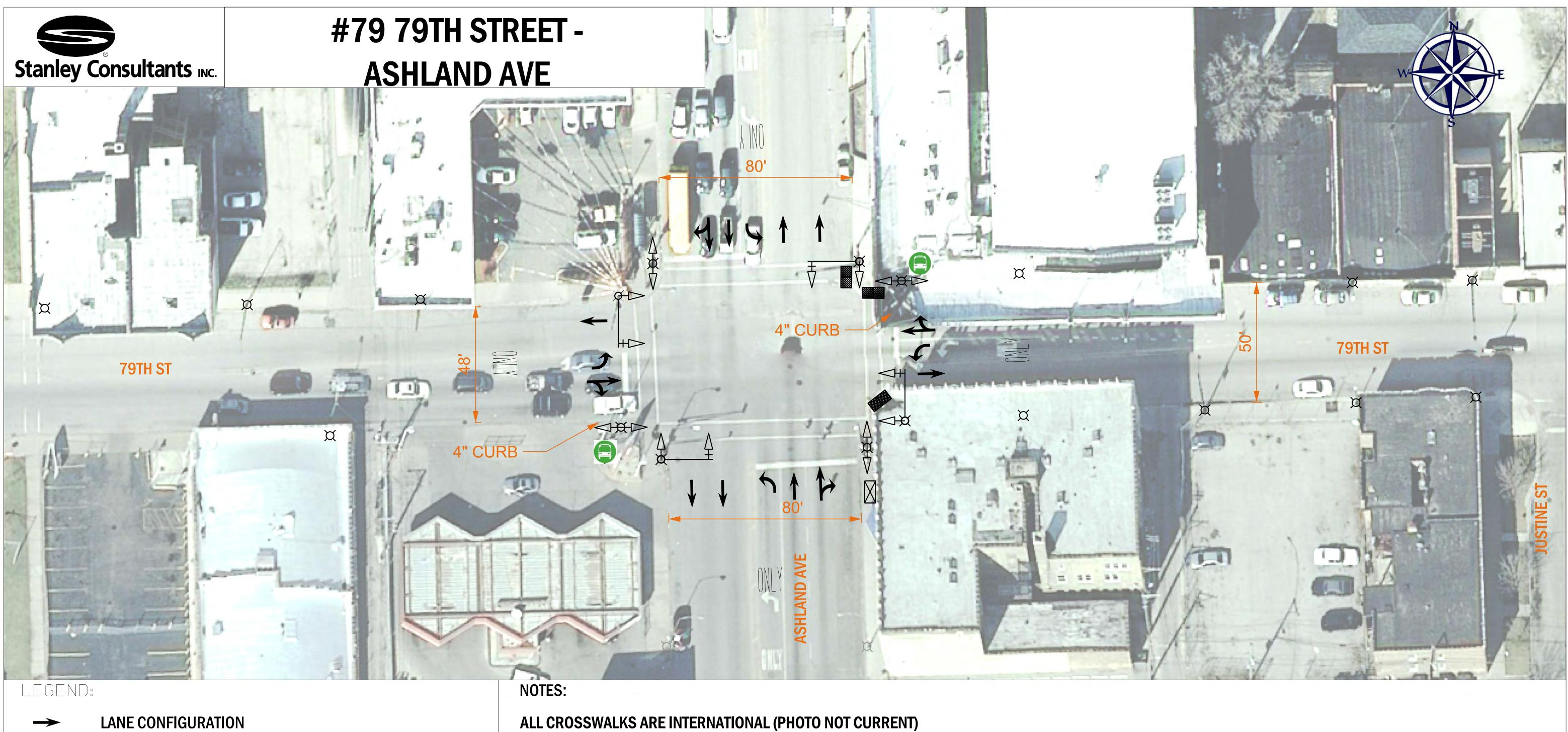
DIVVY STATION

BUS STOP WITH SHELTER

TRAFFIC SIGNAL CONTROLLER

DETECTABLE WARNING AT PEDESTRIAN CROSSING

TRAFFIC SIGNAL WITH BACKPLATE



 \bigcirc ADD Ø

0_____

 $\neg \supset$

+ >

0

R

=

٩٩.

 \bigcirc

 \ge

 \bowtie

DIXY



CHICAGO TRANSIT AUTHORITY CHICAGO DEPARTMENT OF TRANSPORATION



- **BUS STOP WITH BENCH**
- **BUS STOP WITH SHELTER**
- **CTA SUBWAY STAIRS**
- **TRAFFIC SIGNAL POST**
- TRAFFIC SIGNAL CONTROLLER
- LIGHTING CONTROLLER
- **DIVVY STATION**
- **DETECTABLE WARNING AT PEDESTRIAN CROSSING**

M \bigcirc ADD DIXY

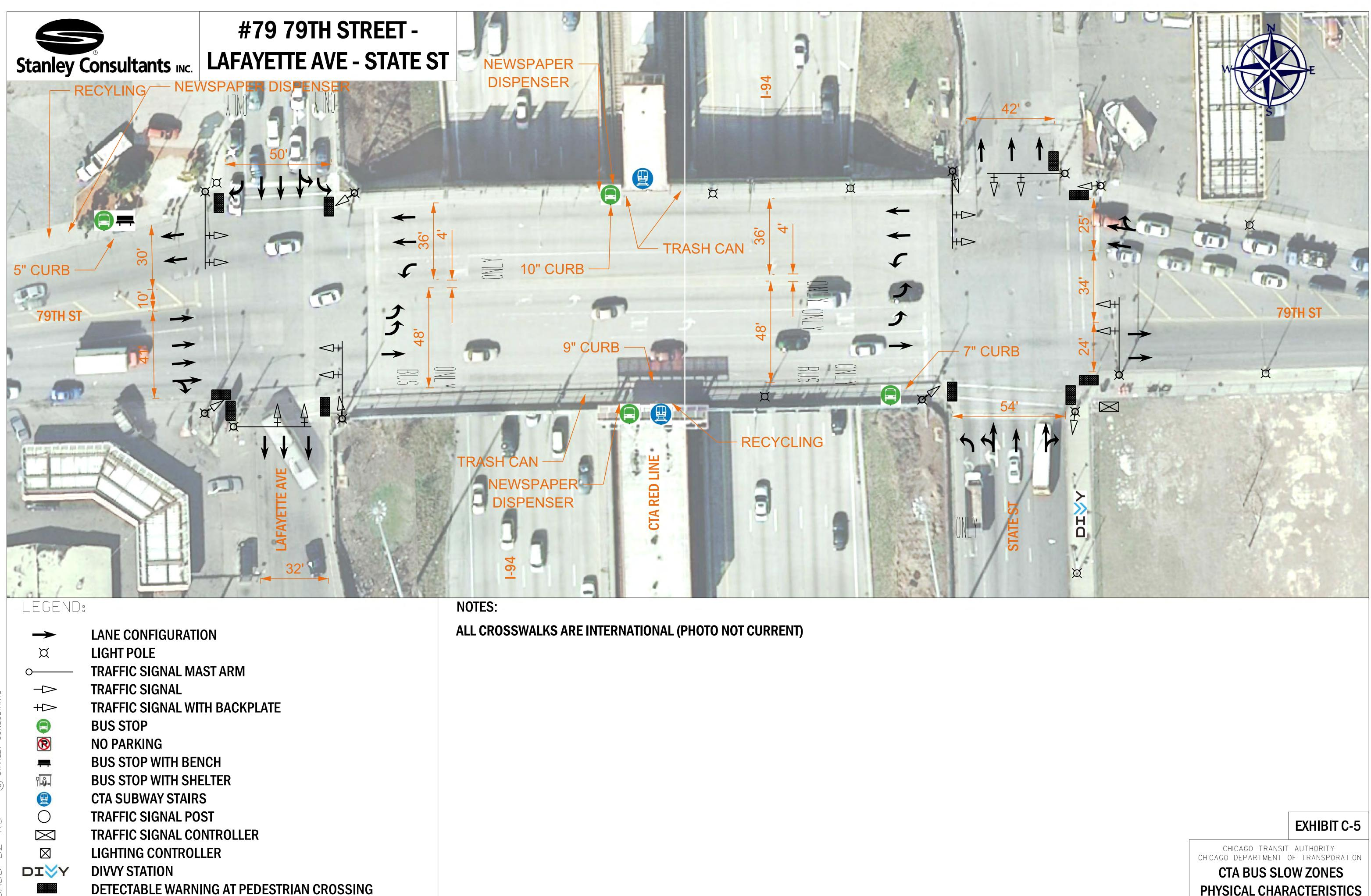
 \bigcirc

 \ge

 \bowtie

EXHIBIT C-4

CHICAGO TRANSIT AUTHORITY CHICAGO DEPARTMENT OF TRANSPORATION



 \bigcirc ADD

PHYSICAL CHARACTERISTICS



STANLEY

M N

LUEND:	
\rightarrow	LANE CONFIGURATION
¤	LIGHT POLE
	TRAFFIC SIGNAL MAST ARM
	TRAFFIC SIGNAL
+ >	TRAFFIC SIGNAL WITH BACKPLATE
9	BUS STOP
R	NO PARKING
=	BUS STOP WITH BENCH
	BUS STOP WITH SHELTER
	CTA SUBWAY STAIRS
\bigcirc	TRAFFIC SIGNAL POST
\bowtie	TRAFFIC SIGNAL CONTROLLER
\boxtimes	LIGHTING CONTROLLER
IXX	DIVVY STATION
	DETECTABLE WARNING AT PEDESTRIAN CROSSING

ALL CROSSWALKS ARE INTERNATIONAL (PHOTO NOT CURRENT)

EXHIBIT C-6

CHICAGO TRANSIT AUTHORITY CHICAGO DEPARTMENT OF TRANSPORATION



 \bigcirc ADD

PHYSICAL CHARACTERISTICS



M \bigcirc A D C

EXHIBIT D – Travel Characteristics

Stanley Co		ts INC.		#7	CHARAC 79 79TH AND CO	ST -						AVERAGE AM PM	QUEUE LENGT	Н	
												(1) str.	-		
a and		The summer of the same	- Ann	AND	EEN CHRIS		NOV PLAN	1 20	VE			-Tr			1
	7:00 AM 4:00 PM	7:15 AM 4:15 PM	7:30 AM 4:30 PM	7:45 AM 4:45 PM	8:00 AM 5:00 PM	8:15 AM 5:15 PM	8:30 AM 5:30 PM	8:45 AM 5:45 PM	1			FIELD	OBSERVA	TIONS	
	_					-	-	_		S. A.		N	ORTH CURB	OF 79TH ST	REET BETWE
DISABLED USAGE	_	_	_	_	_	_	_	_	a		-36	1. W	3 TO NB RIGHT	TURN FROM	79TH ST. ONTO
	_	_	_	-	_	-	_	_		telle +	and the second		OTH WB STOPS HICLES STOPF		ISED. MBUS AVE. SEEM
PICK-UPS	_	_	_	_	_	_	_	_			1		3 TO EB FROM A DMMON FOR SE		.EFT TURNS ON ⁻ RN.
	_	_	_	_	_	_	_	_		1 - 1	1				IC ON 79TH ST. AT BUS STOP C
DROP-OFFS	_	_	_	_	_	_	_	_				AN	ID CROSS KED	ZIE AVE.	3 79TH ST. QUEL
	_	Δ		Δ	_	6		Δ	-	t/	200				E AVE. HAD A GF
PARKING USAGE	_	5	_	5		5		5	Alle -	Mi .					
	-	5	-	5	-	5	-	5	711						
LOADING FREQUENCY	-	-	-	-	-	-	-	-							
the state	-	-	-	-	-	-	-	-	ша		100	1111			
QUEUE LENGTH (FT)	0	35	85	35	35	35	35	0	RAI		CAV		AL MARTIN	IV.	8
	125	75	30	125	30	75	170	30		0	MBUS	and a start		A	1 1 1 1 1
									SAV		LUI.	A	A Start Konstant	11	T State
A TRUE					AN			weard a	-Jer		- III		a light and		3
5	- /10		1		5		-/				-	701	LI CT		
		The local series	min them	the for	an fright man	/. 2 9	79TH ST	= +	17		S	19	H ST C	-	
3	7	()		- 5			-			LAP.		83 FT	33 FT		1.1.1
· 114	tool	· · · · ·	1					- State	5603		man ()	K - yes			
		11			R	a.			0	A LEVE	Jug agag	1 First	and the	A	tor the
				1.1		1.01	- T	1 5 6	· · · · ······························	CAR	1		1 marsa	iter Kanta	
				TOFTA							23 .	6. E.	S	HUNNER	
SC	1 1	1 . 2			EEN CHRIS	1		39 11	VE						
	7:00 AM 4:00 PM	7:15 AM 4:15 PM	7:30 AM 4:30 PM	7:45 AM 4:45 PM	8:00 AM 5:00 PM	8:15 AM 5:15 PM	8:30 AM 5:30 PM	8:45 AM 5:45 PM	- OR C	Caller.	AND FOR	FIELD	OBSERVA	TIONS	
DISABLED	-	-	_	_	-	_	_	_	Share -		21/		SOUTH C	URB OF 79	TH STREET B
USAGE	-	-	-	-	_	-	_	-	e. Hiller		1/1	1. BL	S FREQUENTL	Y LOWERED.	
1	-	-	-	-	_	-	_	-		112			TO WB LEFT T 79TH ST.	URNS ONTO	79TH ST. CONTR
SINT PICK-UPS	_	-	_	-	_	-	_	-				3. EB	TO NB LEFT T	JRNS FROM 7	9TH ST. ONTO K
SULTA	-	-	_	_	_	-	_	_							
DROP-OFFS	_	_	_	-	_	_	_	_	A.		in the				
	_	1	_	1	_	1	_	1	2		A Charles				
PARKING USAGE	_	1	_	2	_	1	_	1		1 A Sta					
	_	_	_		_	-	_	-	1.	Y R	1.				
M FREQUENCY	_	_	_	_	_	_	_	_	W.	1000 -					
	275	200	0	200	0	200	0	275	When when	MAG					
LENGTH (FT)	155	155	210	260	210	260	340	340	a tali i	A L	Street .		1 1		
	100	100	210	200	210	200	540	540	1		4 M				mill at
ù R		Ale O	a . /	M			11/10/03	and hill have a	2 A BA	1	Test.	1 Z		State of	- Antes



TO KEDZIE AVE. IS DIFFICULT FOR SEMI TRUCKS TO COMPLETE.

EEM DELAYED ON GREEN. ONTO 79TH ST. PROHIBITED DURING PEAK HOURS BUT

ST. OP ON NE CORNER OF 79TH ST. AND KEDZIE AVE.

UEUE BACKS INTO KEDZIE AVE. INTERSECTION (USUALLY A GREEN LIGHT).

BETWEEN CHRISTIANA AVE AND ALBANY AVE

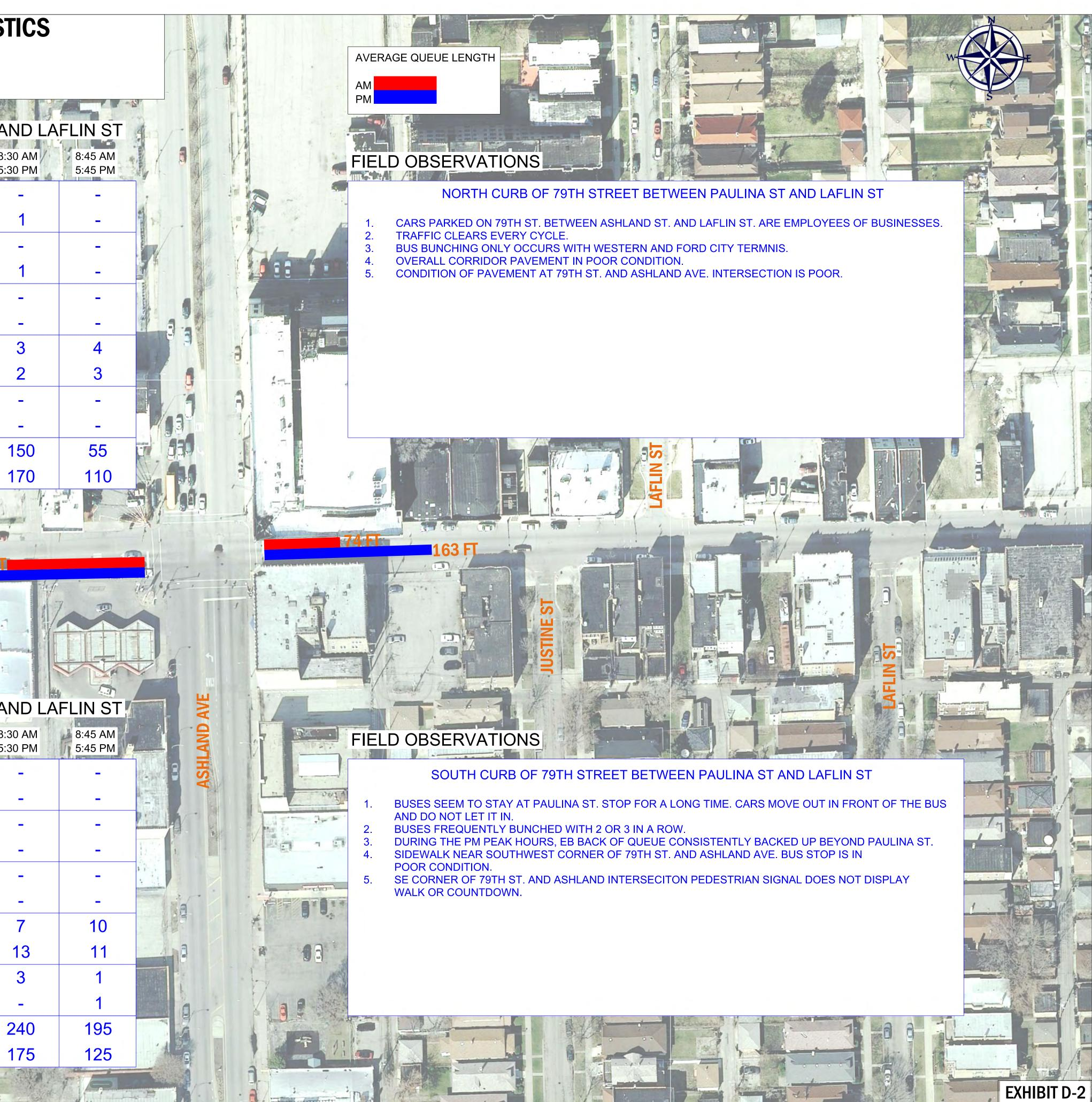
NTRIBUTE TO LONG NB QUEUES ON KEDZIE AVE. SOUTH O KEDZIE AVE. WHEN PROHIBITED.

EXHIBIT D-1

C-----

TRAVEL CHARACTERISTICS #79 79TH ST -

Stanley	Consult:	ants us					
Starney	COnsult	AIILS INC.			ASHL	AND AVE	
	NORTH		79TH ST	REET BE			ΤΔΙ
	7:00 AM 4:00 PM	7:15 AM 4:15 PM		7:45 AM 4:45 PM	8:00 AM 5:00 PM	8:15 AM 5:15 PM	8:3
DISABLED USAGE			1	_			
PICK-UPS	-	_	_	_	_	_	
				-		-	
DROP-OFFS							
DADKINO	1	1	_	1	3	4	
PARKING USAGE	3	4	3	4	5	3	
LOADING FREQUENCY	-	_	-	_	-	-	
	- 15	- 55	- 75	- 55	- 15	- 170	
QUEUE LENGTH (FT)	80	110	145	280	170	240	
			3				
		79TH ST				134	
	BALINAST	CURB OF	79TH ST	REET BE	TWEEN P	AULINA S	TAI
	7:00 AM 4:00 PM	7:15 AM 4:15 PM	7:30 AM 4:30 PM	7:45 AM 4:45 PM	8:00 AM 5:00 PM	8:15 AM 5:15 PM	8:3 5:3
DISABLED USAGE	_	1 -	_	_	-	-	
	-	-	-	_	-	-	
PICK-UPS	-	-	-	-	-	-	
	1	-	-	-	-	-	
DROP-OFFS		-	-	-	-	-	
PARKING	1	4	5	3	4	7	
	11	11	9	9	12	13	
LOADING FREQUENCY	-	-	-	-	-	1	
	1	1	2	1	1	-	
QUEUE LENGTH (FT)	85	115	85	115	155	85	2
	0	270	270	440	340	420	- 0
	. 0 -1						1



TRAVEL CHARACTERISTICS #79 79TH ST -HALSTED ST

Stanley Co	nsultan	ts inc.		H	ALSTED	ST
A	NORTH	CURB OF	- 79TH ST	REET BE	TWEEN P	EORIA ST
	7:00 AM 4:00 PM	7:15 AM 4:15 PM	7:30 AM 4:30 PM	7:45 AM 4:45 PM	8:00 AM 5:00 PM	8:15 AM 5:15 PM
DISABLED	-	-	-	-	-	-
USAGE	-	-	-	1	-	-
PICK-UPS	-	-	-	-	-	-
FICK-UF3	-	1	-	-	-	-
	-	-	-	-	-	-
DROP-OFFS	-	-	-	-	-	-
PARKING	-	-	-	-	1	1
USAGE	4	3	5	2	4	2
LOADING	-	-	-	-	-	-
FREQUENCY	-	-	-	-	-	-
QUEUE	195	195	240	240	155	155
LENGTH (FT)	0	130	160	130	160	195
		· /		And and	198.	The last





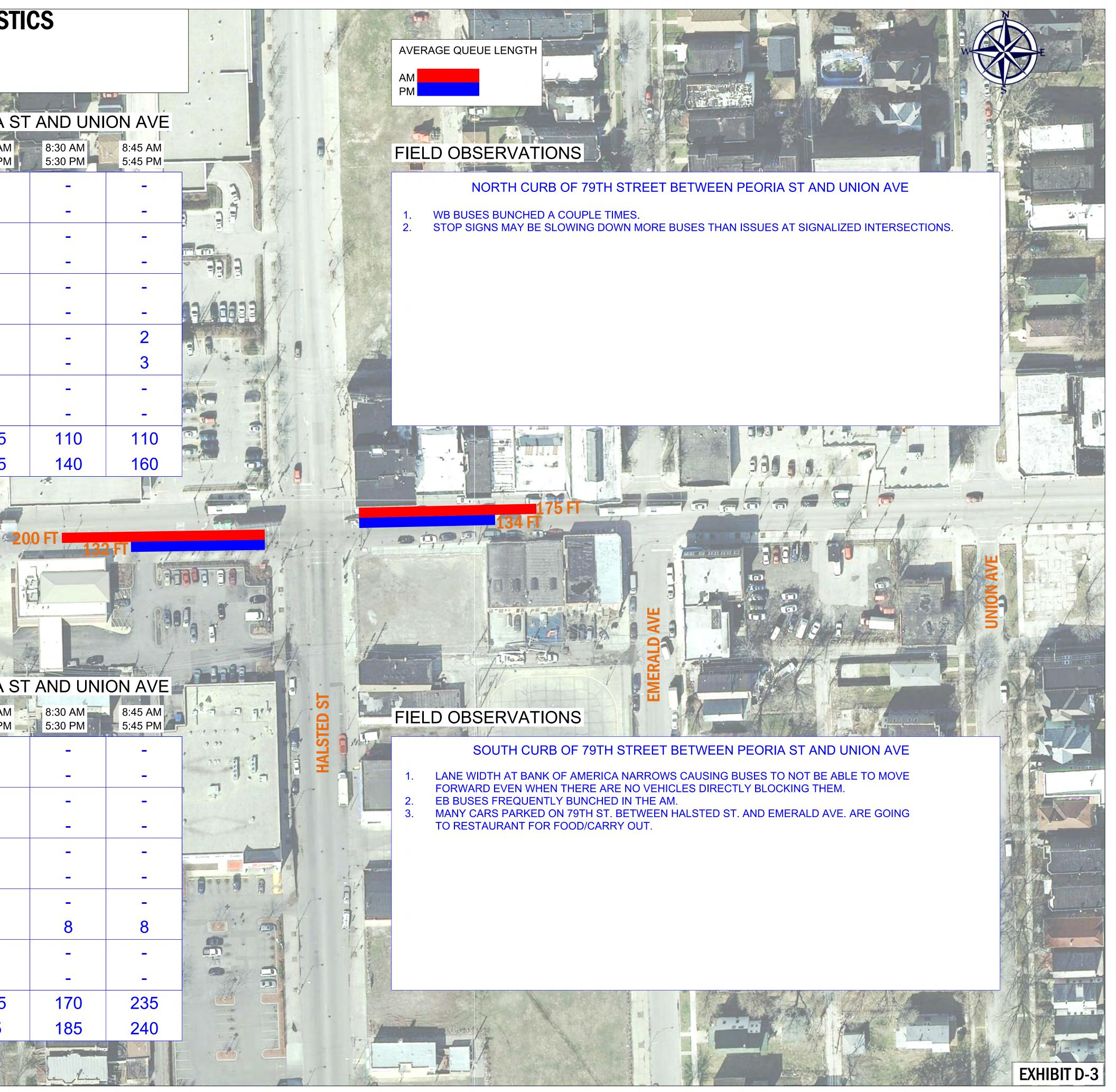
AND AND A COLORING THE AND		and the second s	A DESCRIPTION OF
How How	197		1
		111	S
			H
			N.
1 1.90 .1	-		The state
Provid S. X.	K	The the	
H STREET E	BETWE	EEN PE	ORIA
	the second second	te f	NE TO

朝		3001H	CURD UP	791031	REEIDEI	VVEEN P	EURIA SI
NA TA	- THE PARA	7:00 AM 4:00 PM	7:15 AM 4:15 PM	7:30 AM 4:30 PM	7:45 AM 4:45 PM	8:00 AM 5:00 PM	8:15 AM 5:15 PM
	DISABLED	-	-	_	-	-	-
	USAGE	-	-	-	-	-	-
	PICK-UPS	-	-	-	-	-	-
		-	-	-	-	-	-
	DROP-OFFS	1	-	1	-	-	-
-	DROF-OFF3	-	-	-	-	-	-
	PARKING	-	-	-	-	-	-
	USAGE	4	7	5	5	3	5
		-	-	-	-	-	-
	FREQUENCY	-	-	-	-	-	-
	QUEUE	120	170	170	385	120	235
	LENGTH (FT)	0	150	105	150	150	75
- Child	#7						1 THE

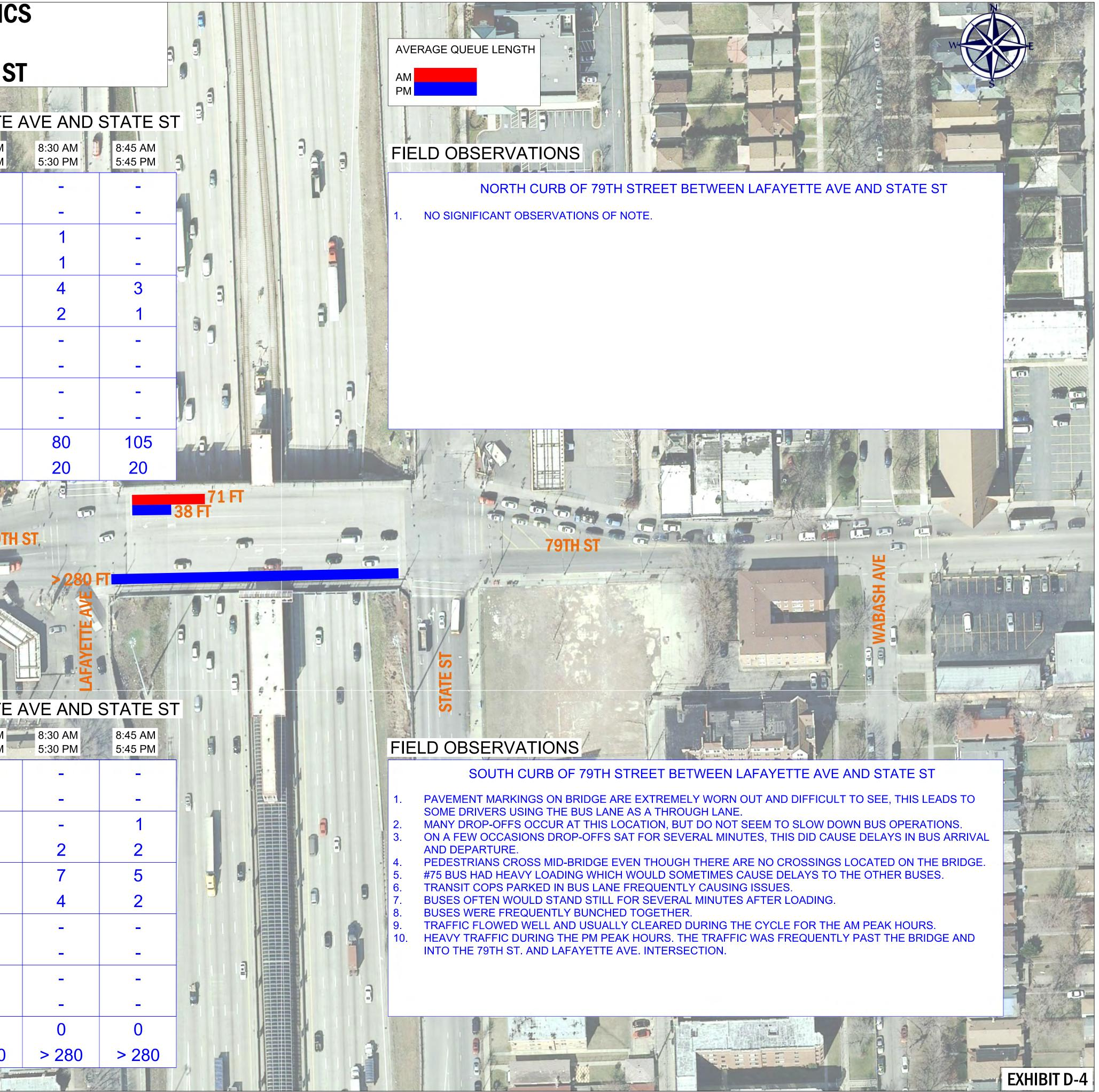
8-

J.L.

 \cap



e Sta	Rev Con	sultants	INC.		AVEL CH #79 Fayette	79TH S	T -
1		NORTH C	URB OF 7	9TH STRE	EET BETV	VEEN LAF	AYETTE
		7:00 AM 4:00 PM	7:15 AM 4:15 PM	7:30 AM 4:30 PM	7:45 AM 4:45 PM	8:00 AM 5:00 PM	8:15 AM 5:15 PM
	DISABLED	-	-	-	-	_	-
	USAGE	-	-	1	-	_	-
-	PICK-UPS	-	-	-	-	1	-
4		-	-	1	1	-	2
		6	3	7	3	2	6
	DROP-OFFS	-	2	2	-	2	2
	PARKING	-	-	-	-	_	-
	USAGE	-	-	-	-	-	-
	LOADING	-	-	-	-	_	-
-	FREQUENCY	-	-	-	-	-	-
	QUEUE	80	65	65	65	45	65
	LENGTH (FT)	45	45	20	45	65	45
							79T
		SOUTH C	URB OF 7	9TH STRE	ET BETV	VEEN LAF	AYETTE
F H		7:00 AM 4:00 PM	7:15 AM 4:15 PM	7:30 AM 4:30 PM	7:45 AM 4:45 PM	8:00 AM 5:00 PM	8:15 AM 5:15 PM
	DISABLED	-	1 <u> </u>	_	_	_	_
	USAGE	-	-	_	_	1	-
0		-	-	_	_	1	1
TAN	PICK-UPS	4	1	1	-	2	3
	and the second second	10	9	11	5	10	5
	DROP-OFFS	1	5	2	2	-	3
	PARKING	_	_	_	_	_	-
	USAGE	-	_	_	_	_	-
0	LOADING FREQUENCY	-	-	_	_	_	-
	TREGOLINOT	-	-	-	-	-	-
	QUEUE LENGTH (FT)	0	0	0	0	0	0
AUL		> 280	> 280	> 280	> 280	> 280	> 280
	All a the	man Lin	i l	A PART	the to		Chates -



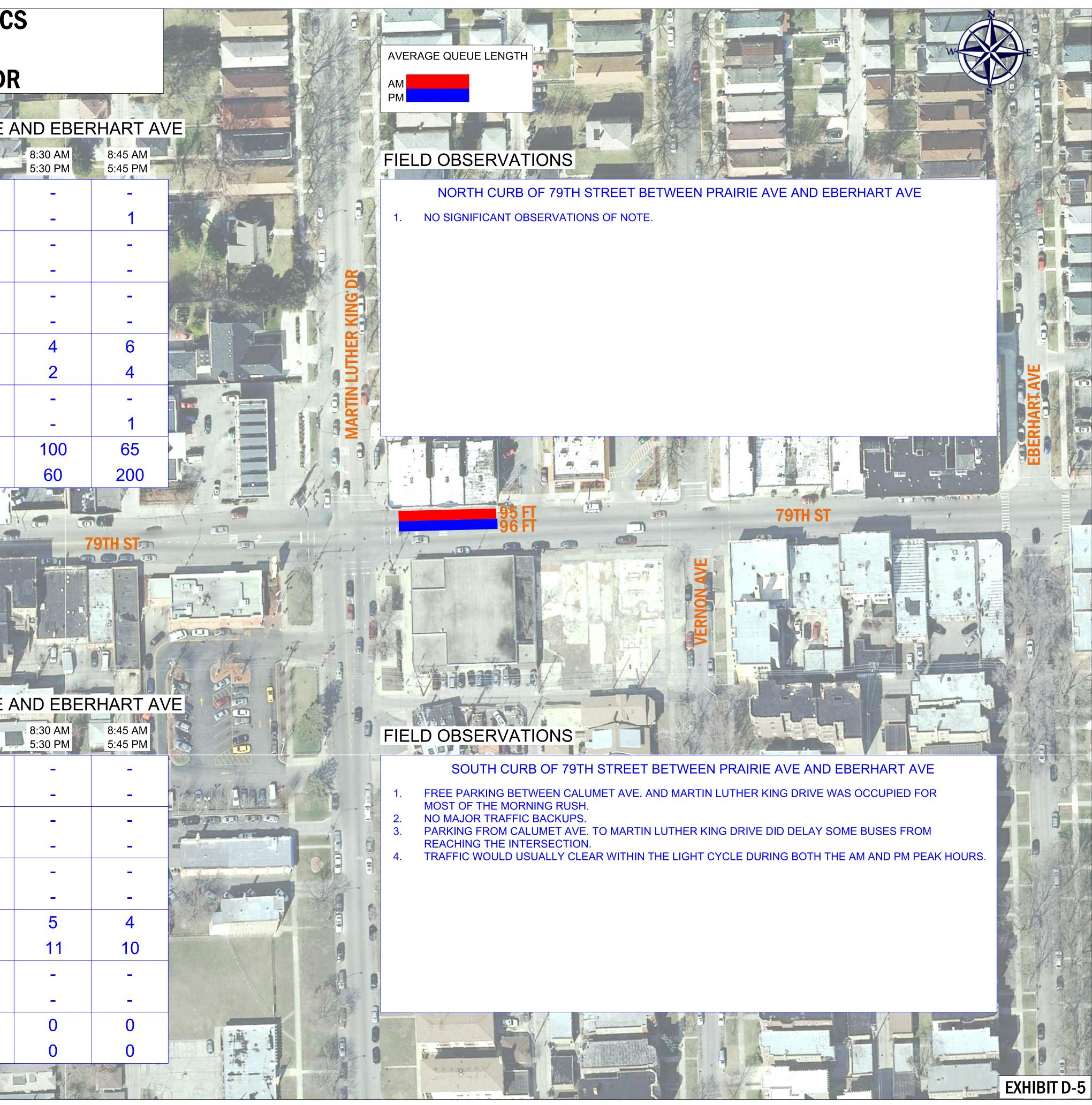
TRAVEL CHARACTERISTICS #79 79TH ST -**MARTIN LUTHER KING DR**

Stanley Consultants INC.

						MAKE		(MAR
- 97		ORTH CU	RB OF 79	TH STRE	ET BETWE	EEN PRAI	RIE AVE A	7
6	Y N	7:00 AM 4:00 PM	7:15 AM 4:15 PM	7:30 AM 4:30 PM	7:45 AM 4:45 PM	8:00 AM 5:00 PM	8:15 AM 5:15 PM	NULL NULL
1	DISABLED	-	-	-	-	-		
	USAGE	_	_	1	-	-	_	
	PICK-UPS	-	-	-	-	-	-	
		-	-	-	-	-	1	
		-	-	-	-	-	-	
K	DROP-OFFS	-	-	-	1	-	-	
0	PARKING	2	2	3	4	3	3	
	USAGE	5	5	3	3	2	2	
	LOADING	-	-	-	-	-	-	
1 =:	FREQUENCY	1	2	-	2	1	2	
	QUEUE	50	50	100	65	165	165	
B E	LENGTH (FT)	120	120	40	40	95	95	



14	1	7:00 AM 4:00 PM	7:15 AM 4:15 PM	7:30 AM 4:30 PM	7:45 AM 4:45 PM	8:00 AM 5:00 PM	8:15 AM 5:15 PM
加	DISABLED	-	-	-	-	-	-
-	USAGE	-	-	-	-	-	-
9	PICK-UPS	-	-	-	-	-	-
		-	-	-	-	-	2
-	DROP-OFFS	2	-	-	-	-	-
-	DROP-OFFS	1	1	-	-	1	-
	PARKING	2	3	2	2	3	2
Ha	USAGE	12	11	11	12	11	11
		-	-	-	-	-	-
AT LA	FREQUENCY	-	-	-	-	-	-
1 m	QUEUE	0	0	0	0	0	0
K	LENGTH (FT)	0	0	0	0	0	0
i		-	1.9			Martin	以建建



	R		TRAVEL CHARACTERISTIC #79 79TH ST -						
Stanley	Consuita	ants inc.	STONY	ISLAND	AVE / S	SOUTH C	;HI		
			A.			e i fu	X		
NOR	TH CURB	OF 79TH	STREET	BETWEEN	N STONY	ISLAND A	VE		
	7:00 AM 4:00 PM	7:15 AM 4:15 PM	7:30 AM 4:30 PM	7:45 AM 4:45 PM	8:00 AM 5:00 PM	8:15 AM 5:15 PM	8 5		
DISABLED USAGE	-	_	_	-	-	-			
	-	-	-	-	-	-			
PICK-UPS	-	-	-	-	-	-			
FICK-OF3	-	-	-	-	-	-			
DROP-OFFS	-	-	-	-	-	-			
	-	-	-	-	1	1			
PARKING	-	1	1	1	1	1			
USAGE	2	2	1	2	2	2			
LOADING	-	-	-	-	-	-			
FREQUENCY	4	1	1	2	1	1			
QUEUE LENGTH (FT)	45	65	15	180	245	135			
	320	160	40	85	115	115			

	SOUT	TH CURB	OF 79TH	STREET	BETWEEN	STONY	ISLAND A	VE
		7:00 AM 4:00 PM	7:15 AM 4:15 PM	7:30 AM 4:30 PM	7:45 AM 4:45 PM	8:00 AM 5:00 PM	8:15 AM 5:15 PM	8: 5:
	DISABLED	-	-	-	-	-	-	
	USAGE	-	-	-	-	-	-	
	PICK-UPS	-	-	-	-	1	1	
ANTS		1	-	-	1	-	-	
CONSULTANTS	DROP-OFFS	-	-	-	1	-	-	
,	DROP-OFFS	-	-	-	-	-	-	
STANLEY	PARKING	-	-	-	-	-	-	
S S	USAGE	1	2	4	4	2	4	
	LOADING	-	-	-	-	-	-	
M M	FREQUENCY	1	-	-	-	-	-	
– M	QUEUE	-	-	-	-	-	-	
\square	LENGTH (FT)	-	-	_	-	-	-	
CAD		A A			L.C.			

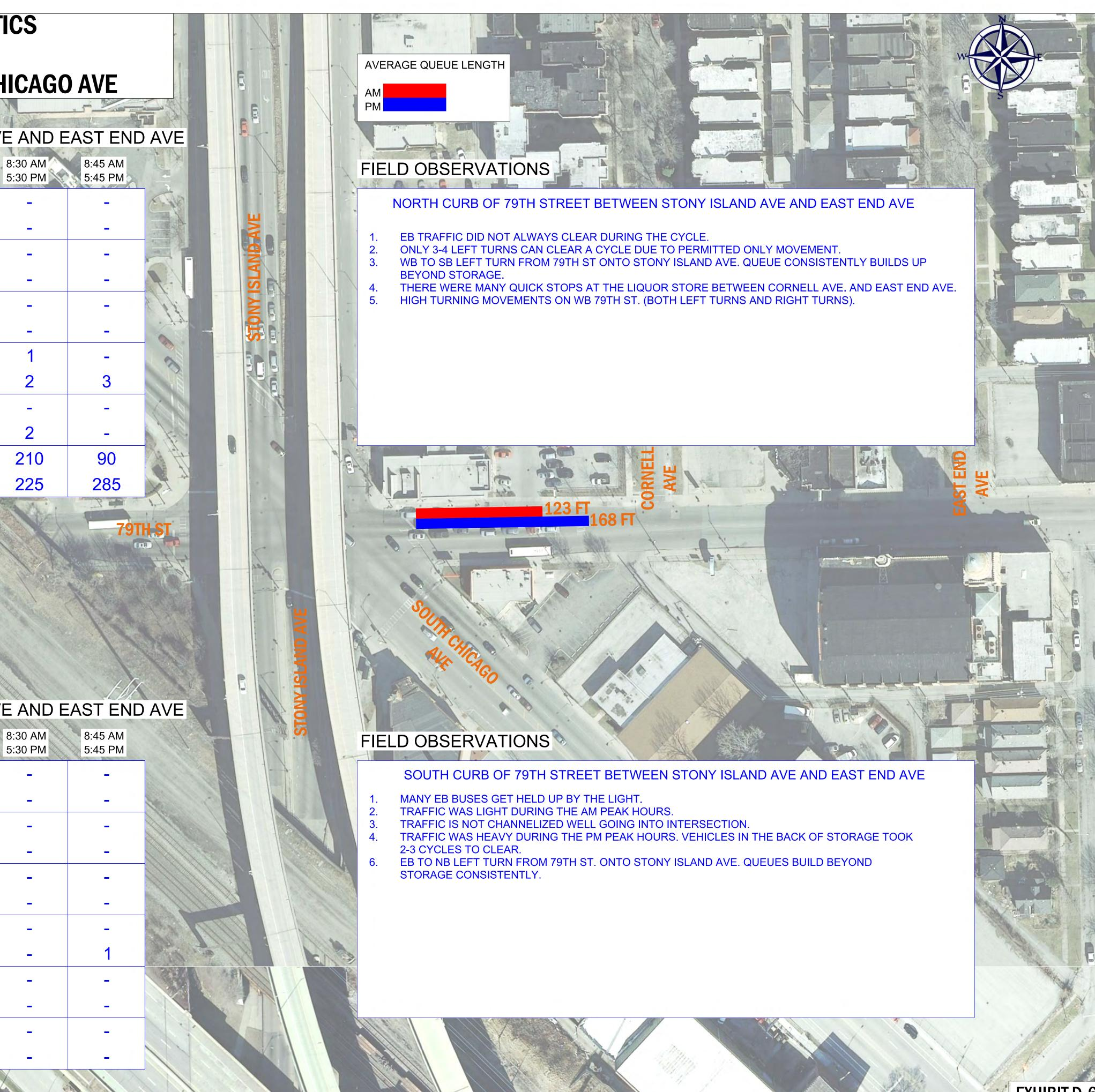
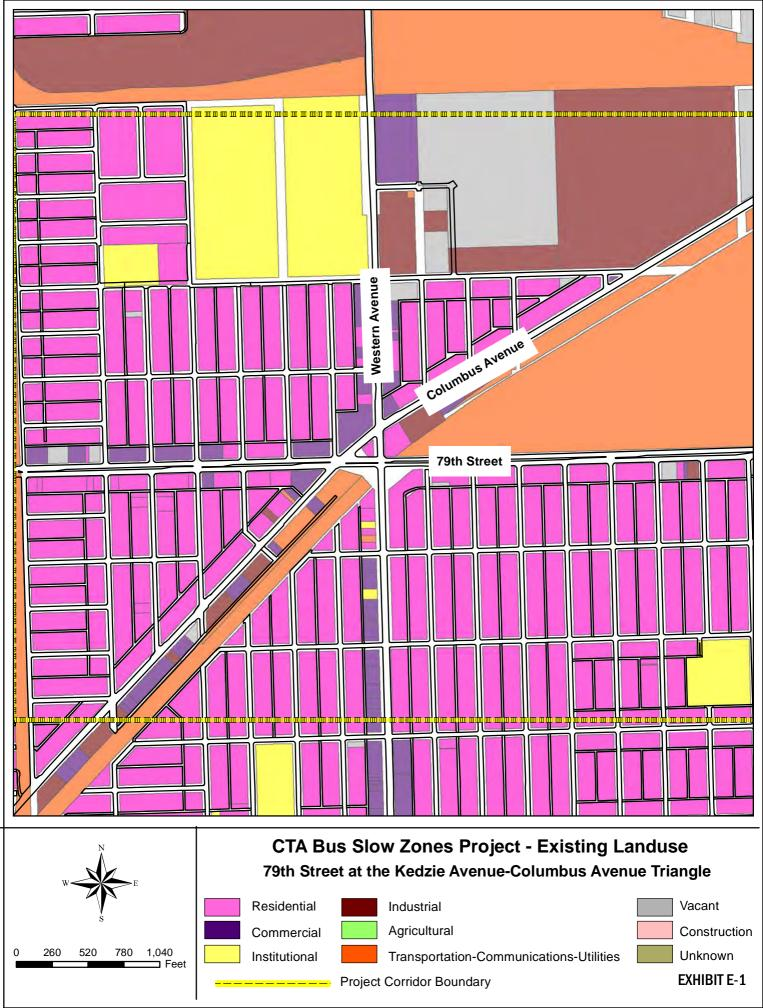
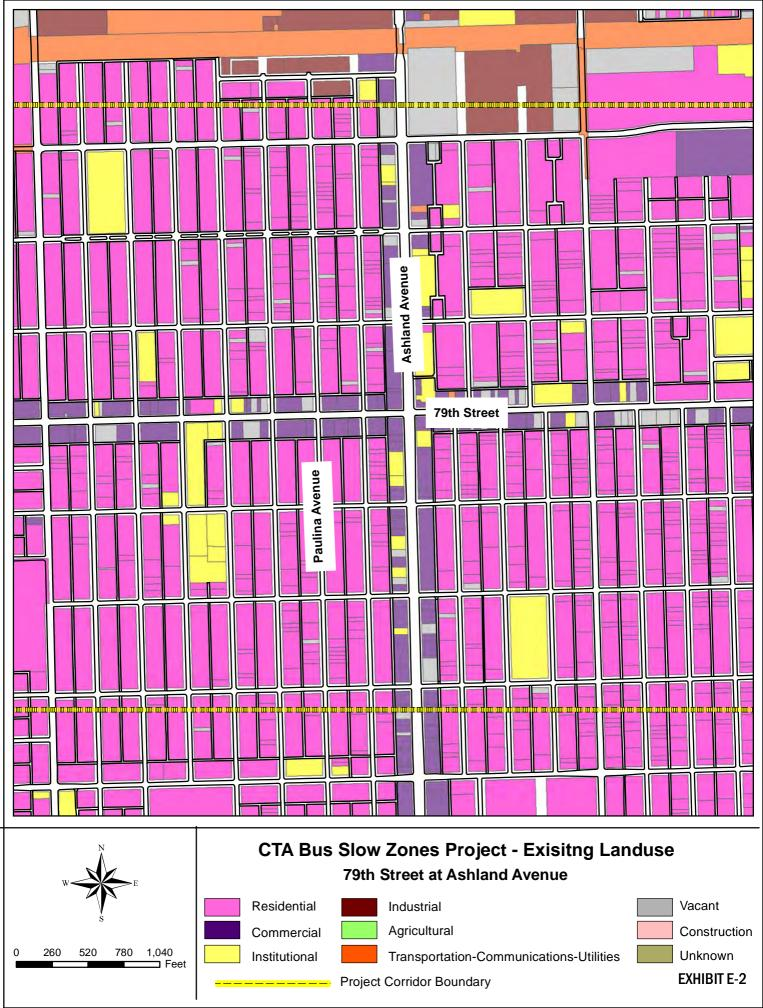
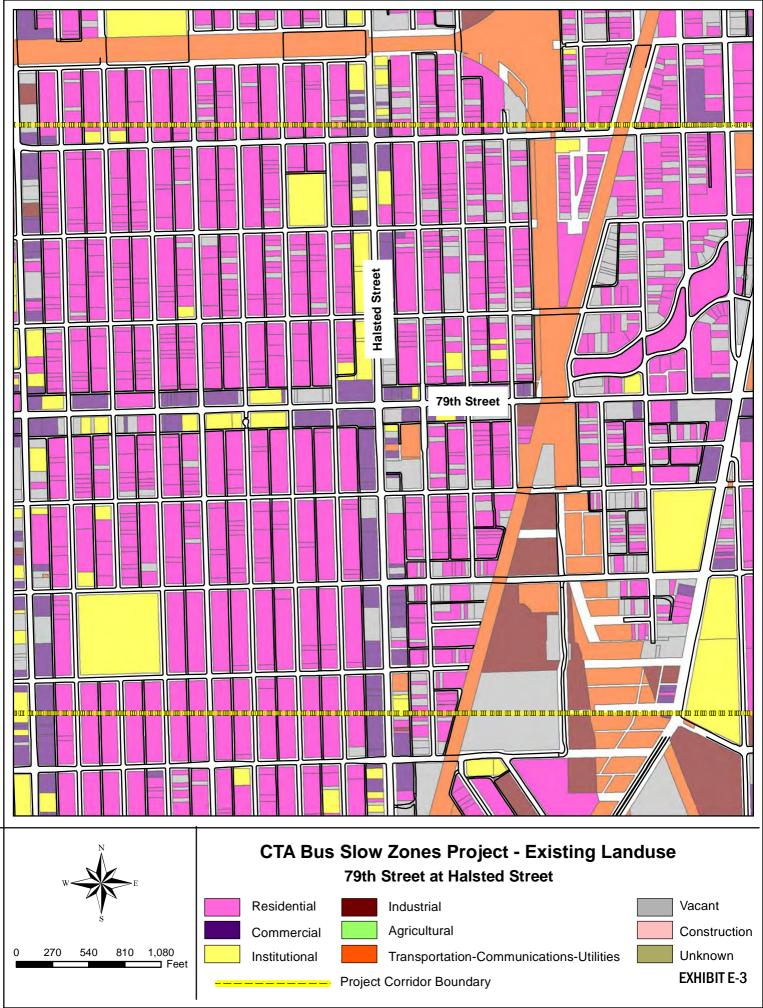


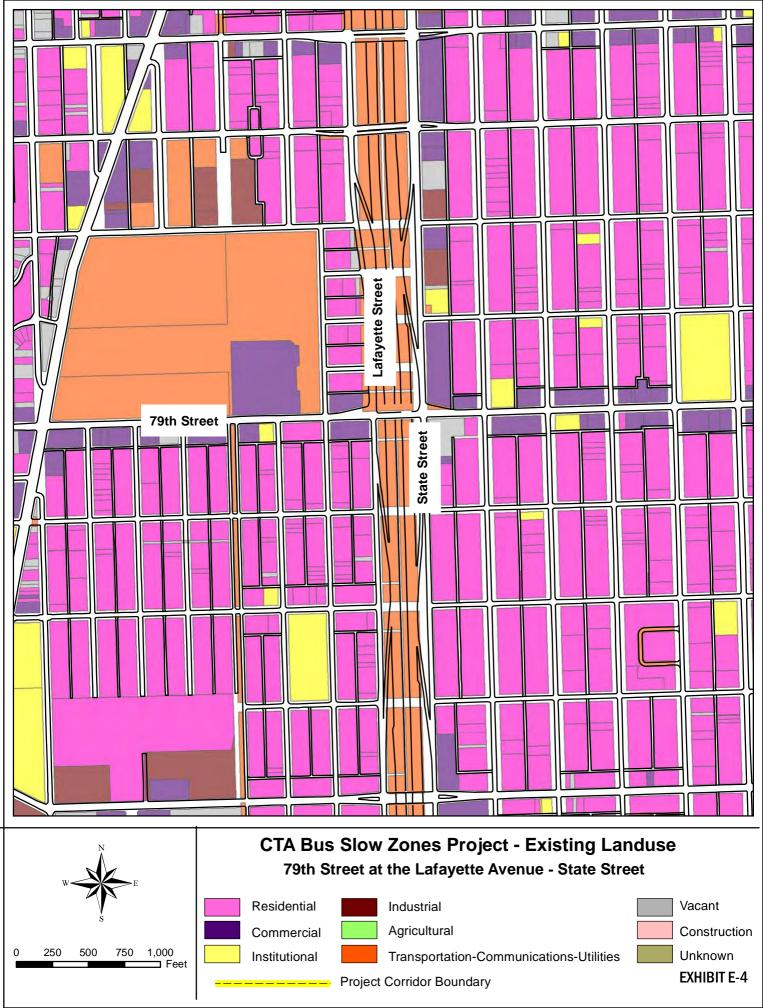
EXHIBIT D-6

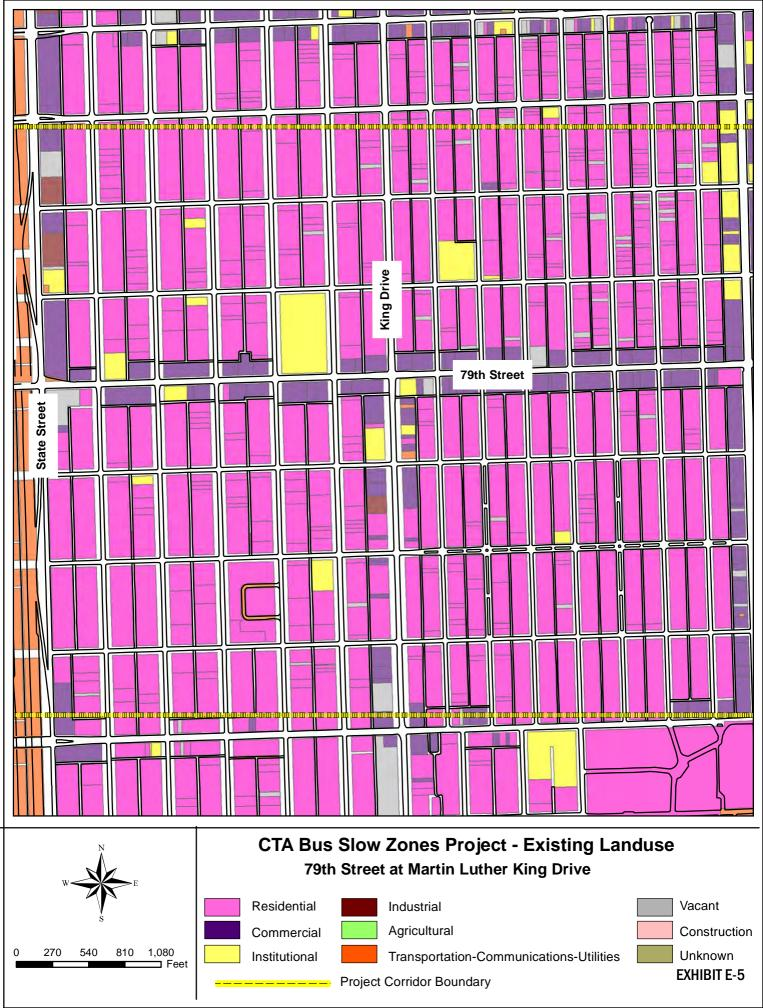
EXHIBIT E – Socioeconomic and Land Use Maps











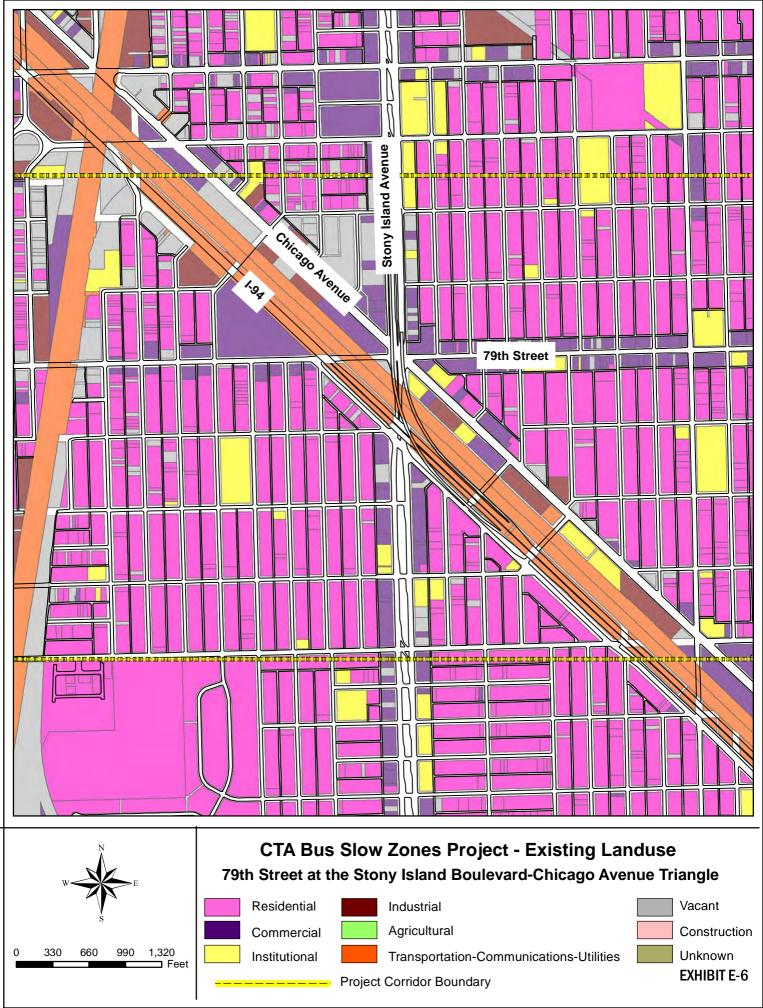
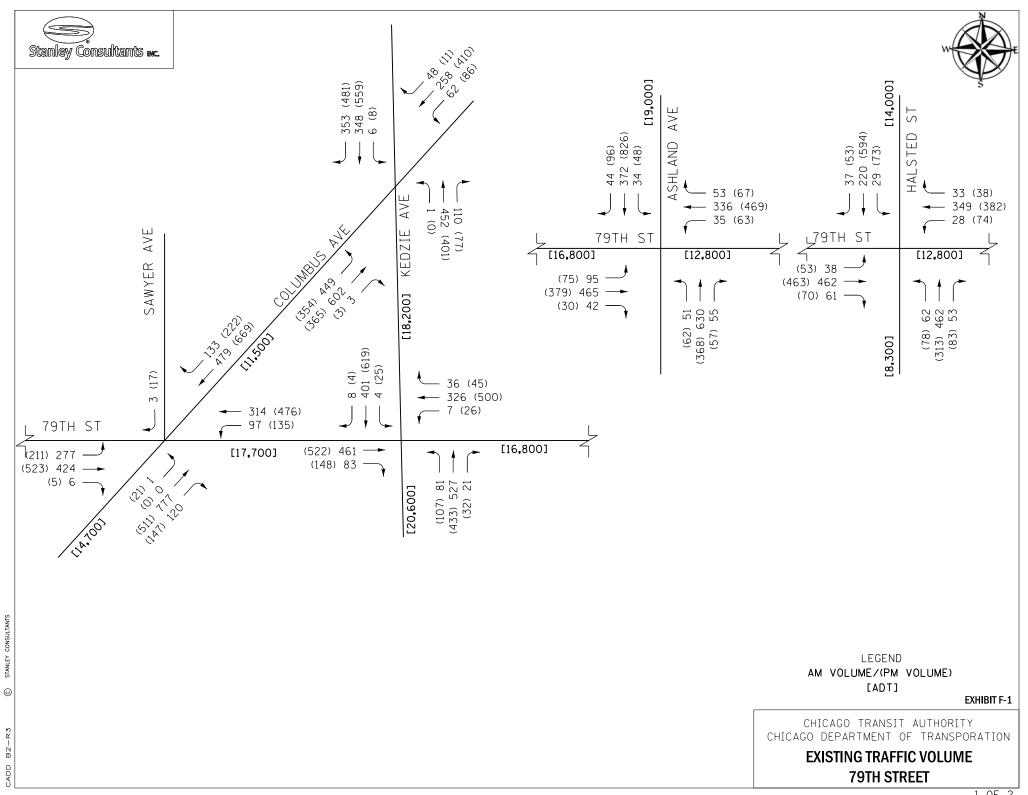
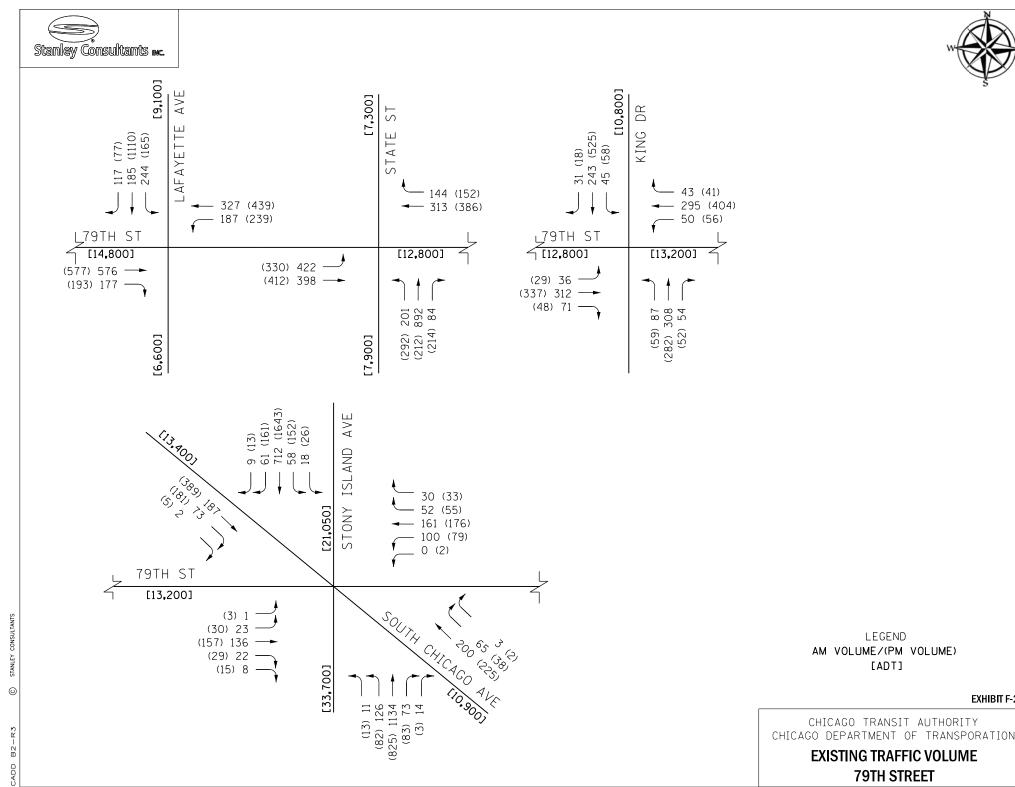


EXHIBIT F – Existing ADT/DHV



1 OF 2

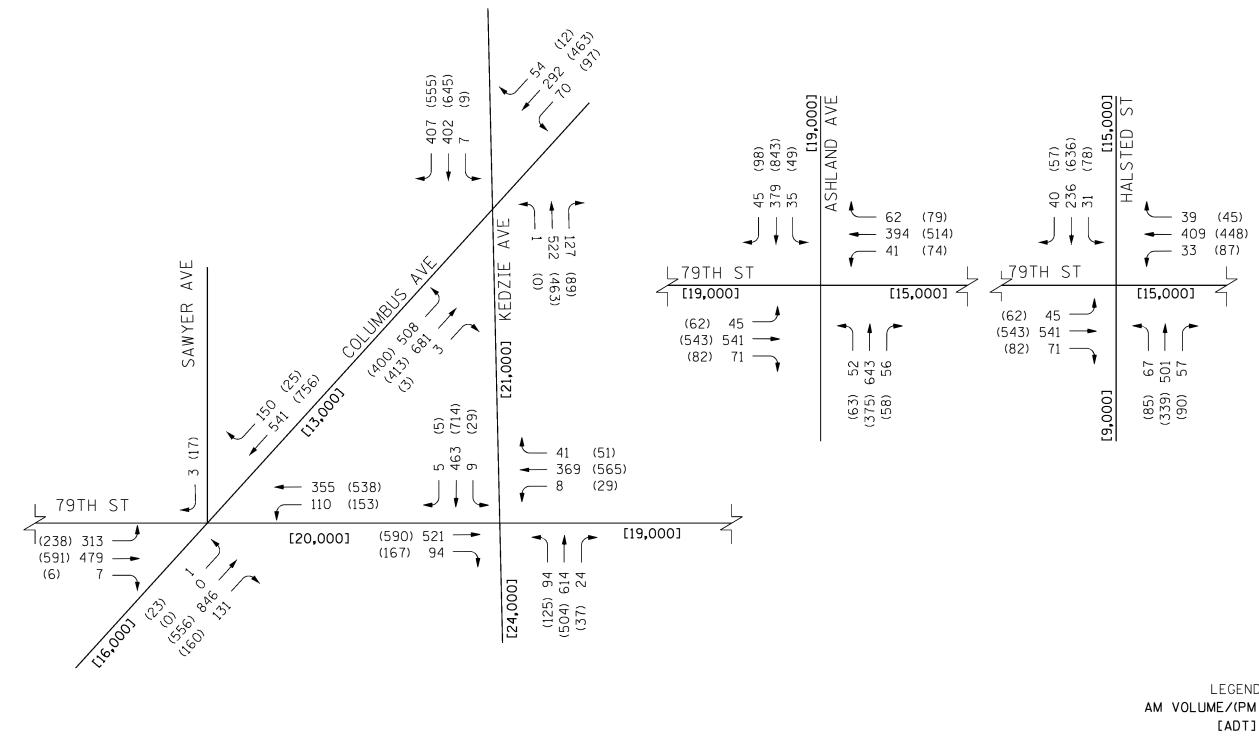


2 OF 2

EXHIBIT F-2

EXHIBIT G – Projected ADT





 \odot Б С N B Q

1 OF 2

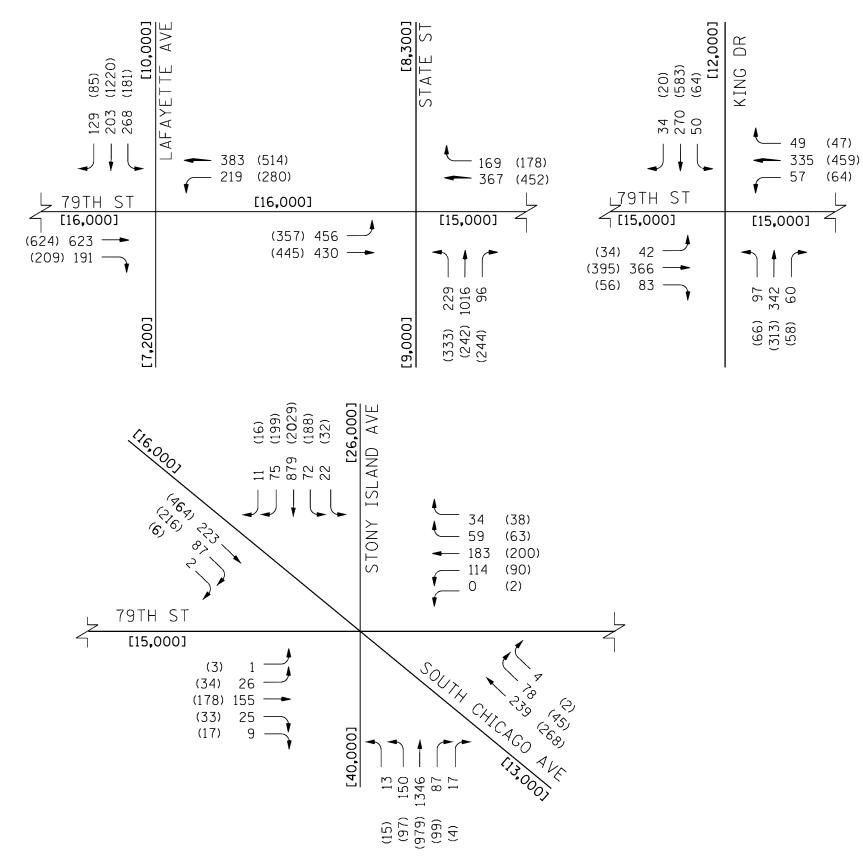
PROJECTED TRAFFIC VOLUME 79TH STREET

CHICAGO TRANSIT AUTHORITY CHICAGO DEPARTMENT OF TRANSPORATION

EXHIBIT G-1

LEGEND AM VOLUME/(PM VOLUME)





 \odot Б С N B Q

2 OF 2

PROJECTED TRAFFIC VOLUME 79TH STREET

CHICAGO TRANSIT AUTHORITY CHICAGO DEPARTMENT OF TRANSPORATION

EXHIBIT G-2

LEGEND AM VOLUME/(PM VOLUME) [ADT]



EXHIBIT H – Improvement Recommendations Kedzie Avenue at Columbus Avenue



- **BUS STOP NO PARKING**
- **BUS STOP WITH BENCH**
- 9.6. **BUS STOP WITH SHELTER**
- **CTA SUBWAY STAIRS** \bigcirc
- **TRAFFIC SIGNAL POST** \bowtie TRAFFIC SIGNAL CONTROLLER
- LIGHTING CONTROLLER \boxtimes
- DIVY **DIVVY STATION**

- **PROPOSED BUS STOP**
- **REMOVE BUS STOP**
- SIDEWALK MODIFICATIONS

PEAK HOUR BUS LANE A BUS LANE A BUSES ONLY

- IMPLEMENT COMBINED RIGHT TURN AND BUS LANE FOR EB 79TH ST AT COLUMBUS AVE AND KEDZIE ST.
- RESTRICT WB RIGHT TURN AT COLUMBUS AVE.
- SAWYER AVE: IMPLEMENT CUL-DE-SAC. •
- SAWYER AVE ALTERNATIVE: IMPLEMENT ONE-WAY TRAFFIC NORTHBOUND. •
- INSTALL QUEUE JUMP SIGNAL AND NEW CONTROLLER.

LONG TERM IMPROVEMENTS:

- RESURFACE ROADWAY.
- RED PAVEMENT MARKINGS.
- PEAK HOUR BUS LANE SIGN STRUCTURES.

0

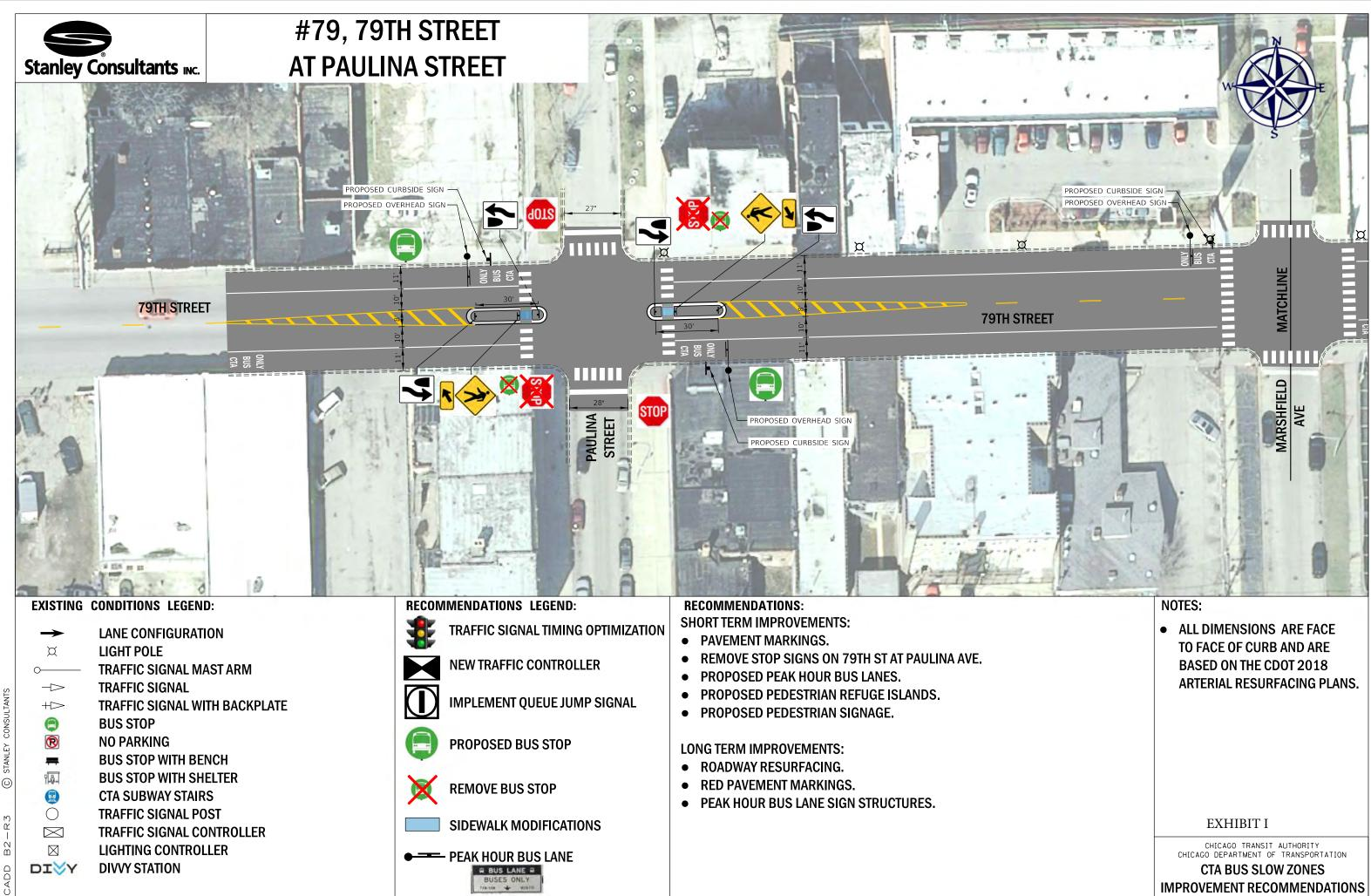
R

=

EXHIBIT H

CHICAGO TRANSIT AUTHORITY CHICAGO DEPARTMENT OF TRANSPORTATION **CTA BUS SLOW ZONES**

EXHIBIT I – Improvement Recommendations Paulina Street and Ashland Avenue



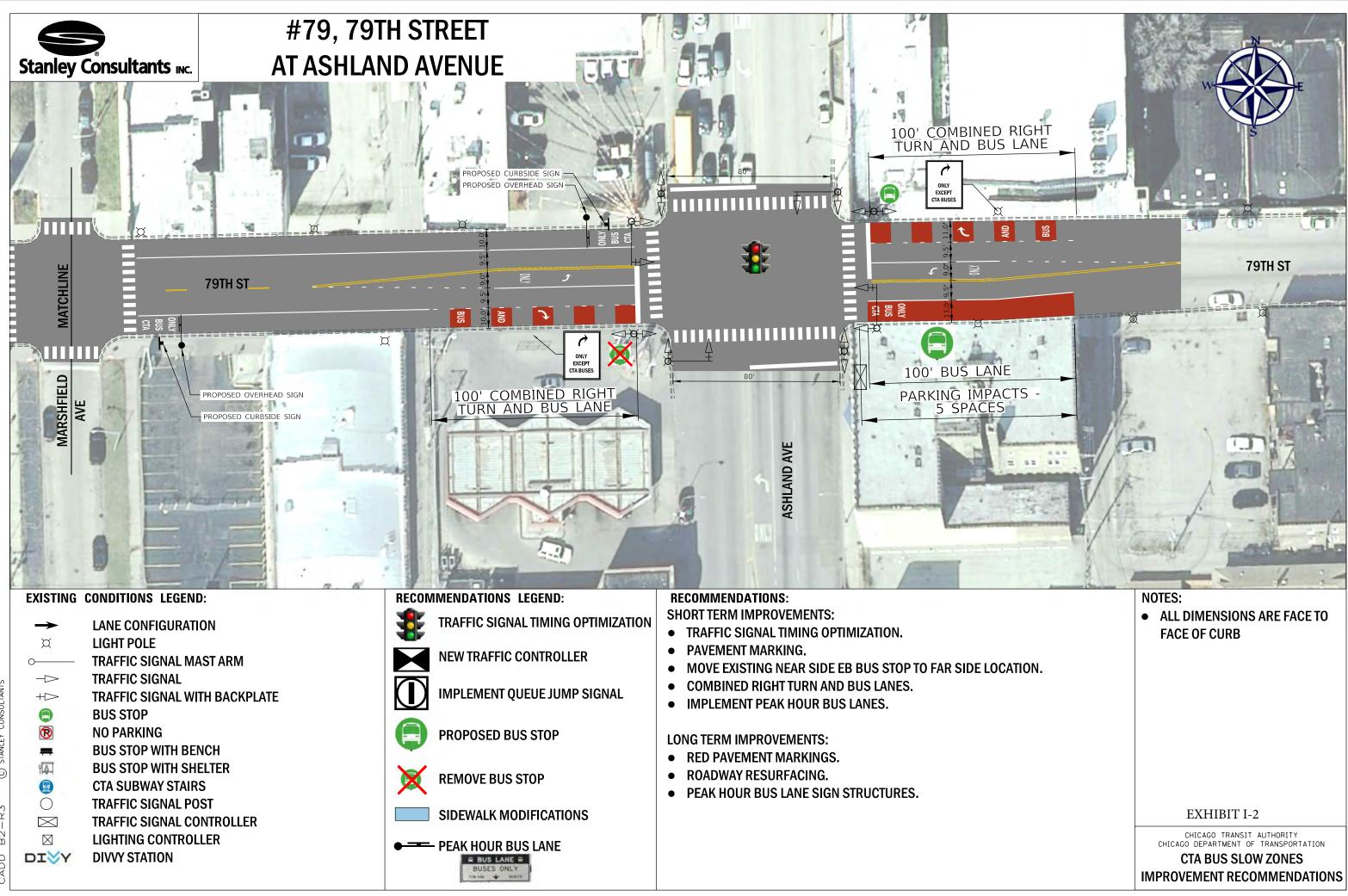
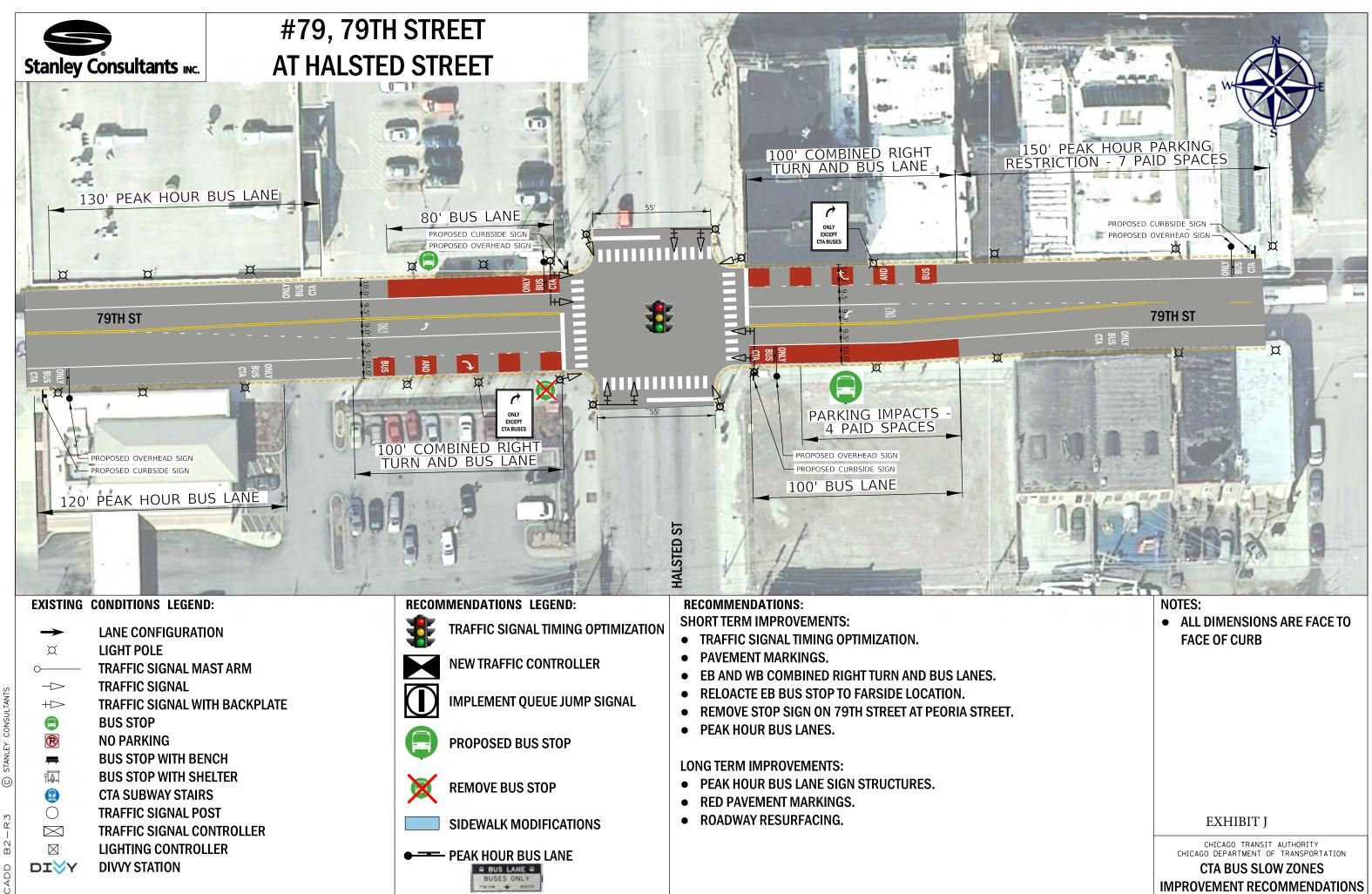


EXHIBIT J – Improvement Recommendations Halsted Street and Union Avenue





- Ø LIGHT POLE 0—
 - **TRAFFIC SIGNAL MAST ARM**
- TRAFFIC SIGNAL $\neg \supset$
- TRAFFIC SIGNAL WITH BACKPLATE + >0
- **BUS STOP** R **NO PARKING**
 - **BUS STOP WITH BENCH**
- = 98-**BUS STOP WITH SHELTER**
- **CTA SUBWAY STAIRS**
- \bigcirc **TRAFFIC SIGNAL POST**
- \bowtie TRAFFIC SIGNAL CONTROLLER \boxtimes
- LIGHTING CONTROLLER DIVY
 - **DIVVY STATION**



REMOVE BUS STOP

PROPOSED BUS STOP

NEW TRAFFIC CONTROLLER

IMPLEMENT QUEUE JUMP SIGNAL

SIDEWALK MODIFICATIONS

 PEAK HOUR BUS LANE R BUS LANE R BUSES ONLY

- REMOVE STOP SIGNS ON 79TH ST AT UNION AVE.
- PAVEMENT MARKINGS.
- MOVE BUS STOPS ON 79TH ST TO LOWE AVE. •
- PROPOSED PEAK HOUR BUS LANES.

LONG TERM IMPROVEMENTS:

- **ROADWAY RESURFACING.** •
- PEAK HOUR BUS LANE SIGN STRUCTURES.

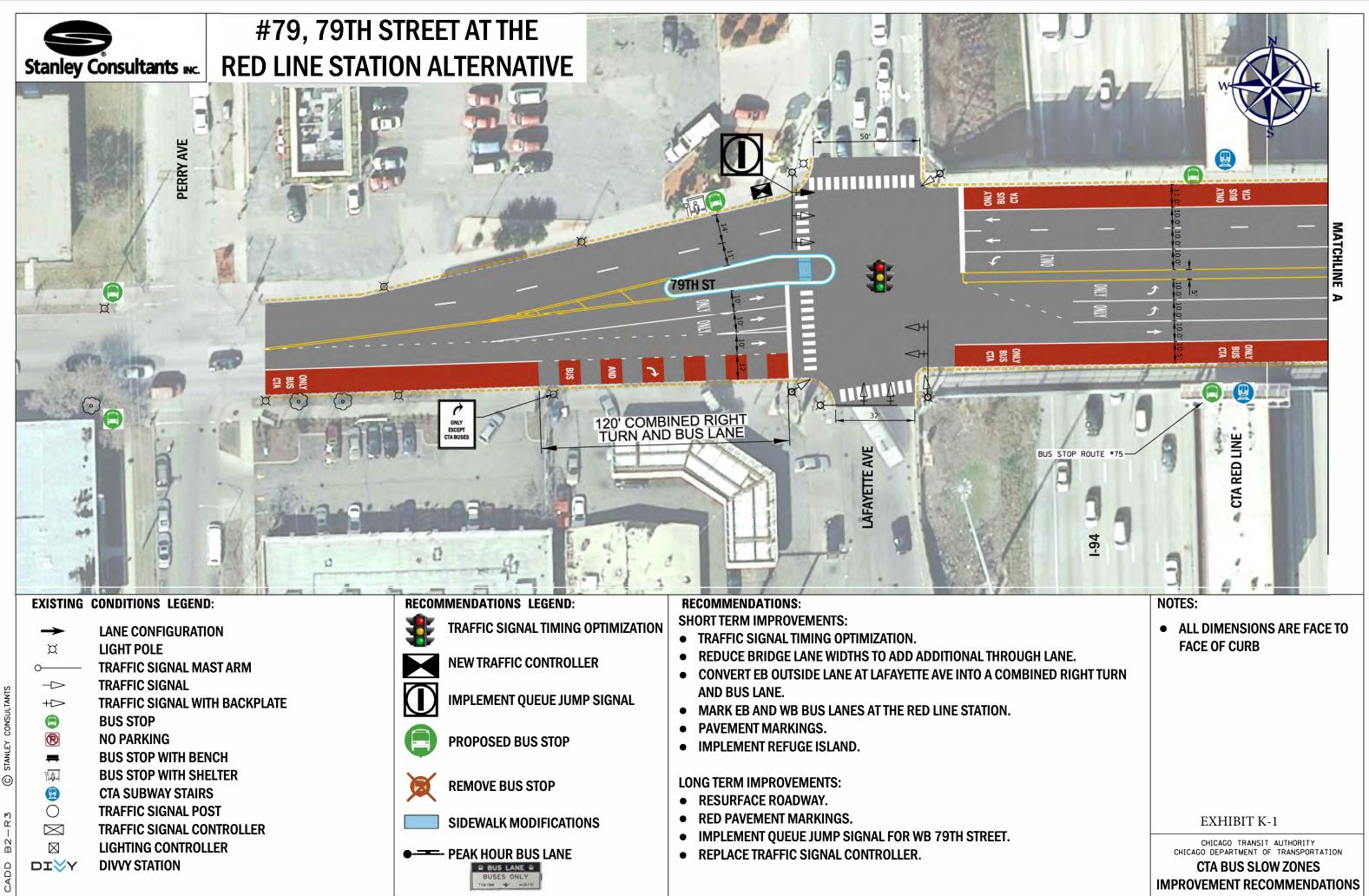
 \odot BN CADD

TO FACE OF CURB AND ARE **BASED ON THE CDOT 2018** ARTERIAL RESURFACING PLANS.

EXHIBIT J-2

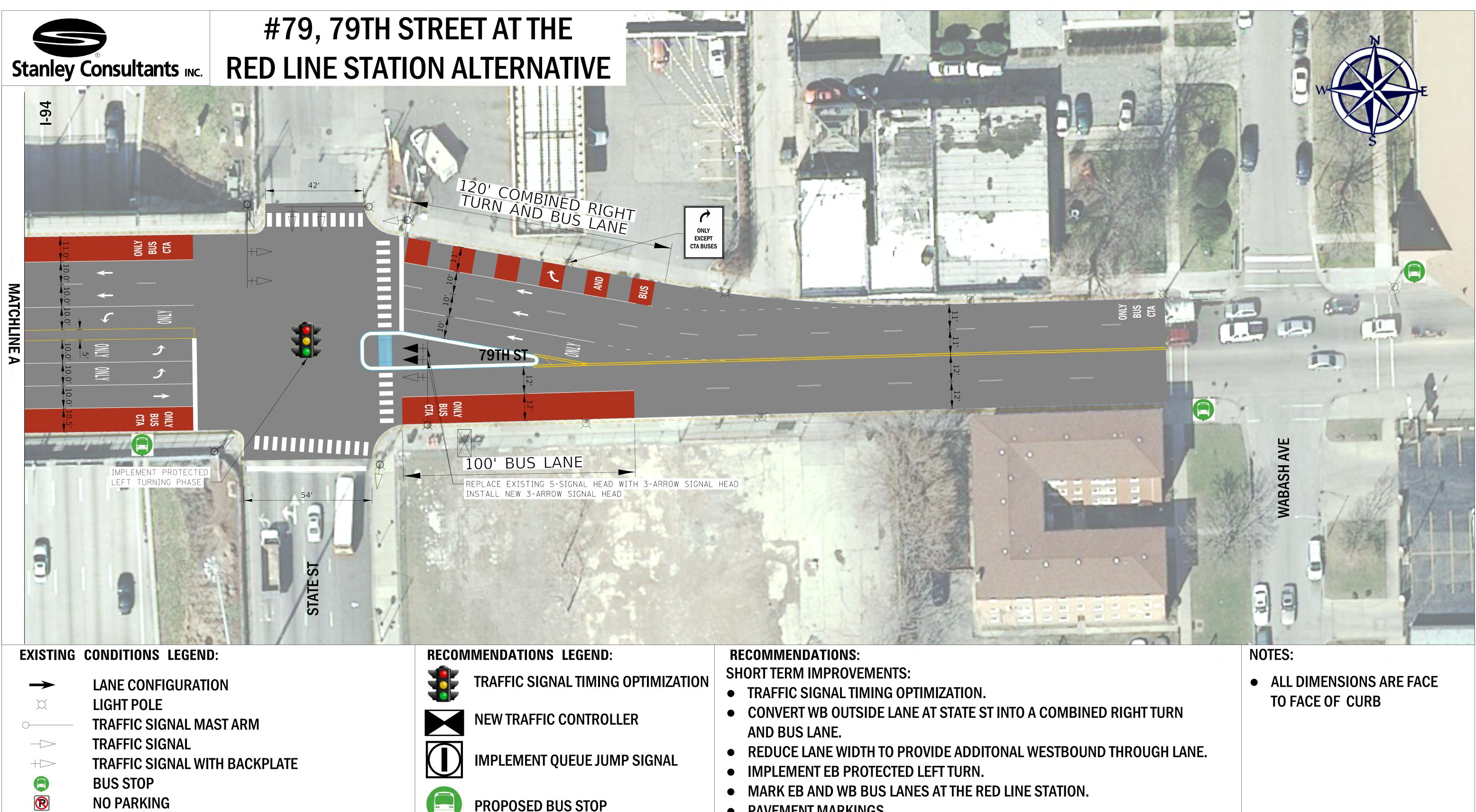
CHICAGO TRANSIT AUTHORITY CHICAGO DEPARTMENT OF TRANSPORTATION **CTA BUS SLOW ZONES**

EXHIBIT K – Improvement Recommendations CTA Red Line Station (Lafayette Avenue and State Street)









BUS STOP WITH BENCH

- **BUS STOP WITH SHELTER**
- **CTA SUBWAY STAIRS**
- **TRAFFIC SIGNAL POST**
- **TRAFFIC SIGNAL CONTROLLER**
- LIGHTING CONTROLLER
- **DIVVY STATION**

=

¶.ĝ._]

 \bigcirc

 \sum

DIVY



7AM-9AM 🔸 MON-FRI

PROPOSED BUS STOP

REMOVE BUS STOP

SIDEWALK MODIFICATIONS

• – PEAK HOUR BUS LANE BUSES ONLY

- PAVEMENT MARKINGS.
- IMPLEMENT REFUGE ISLAND.

LONG TERM IMPROVEMENTS:

- RESURFACE ROADWAY.
- RED PAVEMENT MARKINGS.

EXHIBIT K-2

CHICAGO TRANSIT AUTHORITY CHICAGO DEPARTMENT OF TRANSPORTATION

CTA BUS SLOW ZONES IMPROVEMENT RECOMMENDATIONS

EXHIBIT L – Improvement Recommendations Martin Luther King Drive



- 9.6. **BUS STOP WITH SHELTER**
- **CTA SUBWAY STAIRS**
- \bigcirc **TRAFFIC SIGNAL POST**
- \bowtie TRAFFIC SIGNAL CONTROLLER \boxtimes
- LIGHTING CONTROLLER DIVY
 - **DIVVY STATION**

- SIDEWALK MODIFICATIONS
- PEAK HOUR BUS LANE R BUS LANE R BUSES ONLY

REMOVE BUS STOP

 \odot N ⊡ CADD

EXHIBIT L

CHICAGO TRANSIT AUTHORITY CHICAGO DEPARTMENT OF TRANSPORTATION **CTA BUS SLOW ZONES**

EXHIBIT M – Improvement Recommendations Stony Island Avenue and South Chicago Avenue

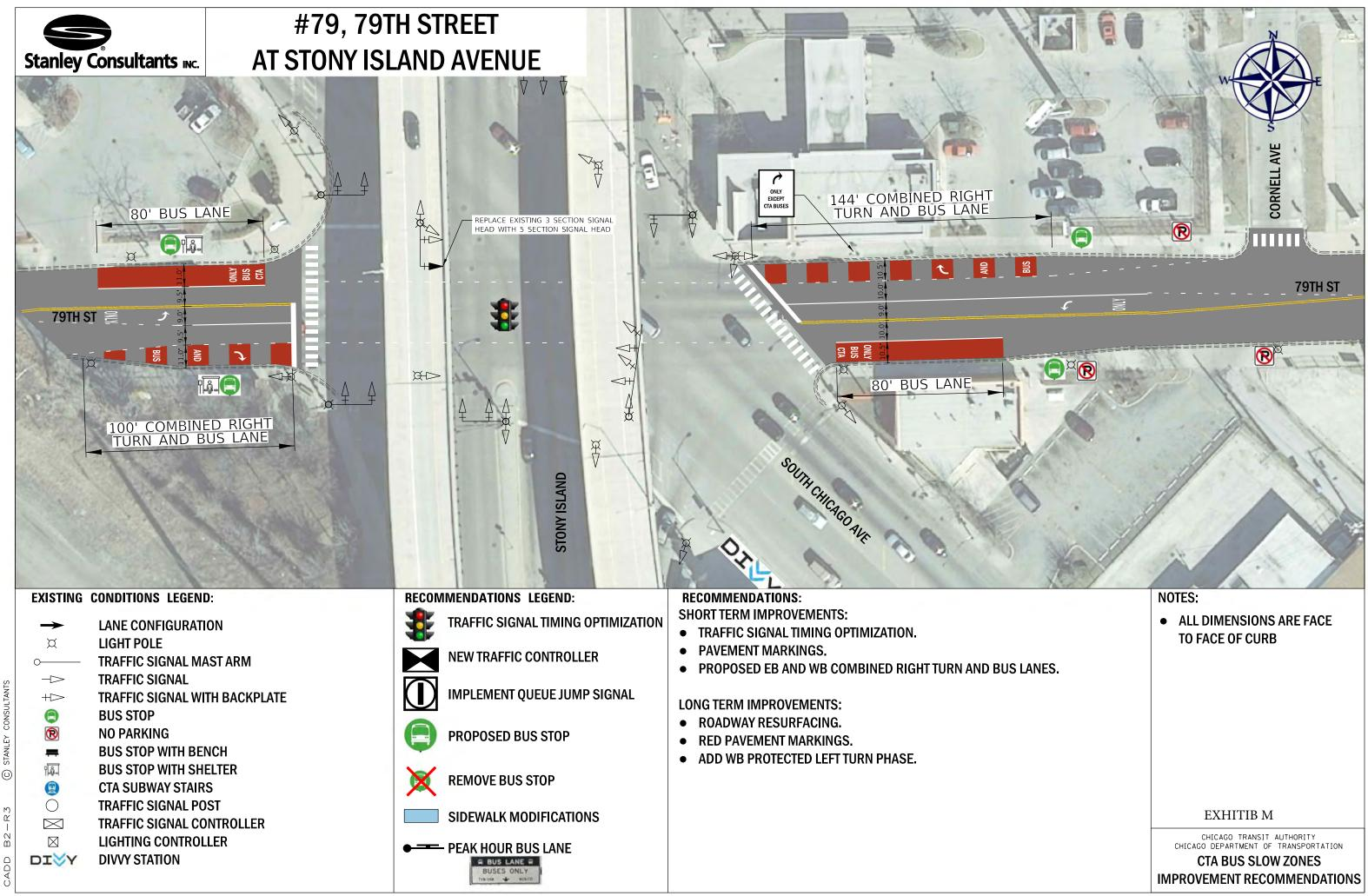
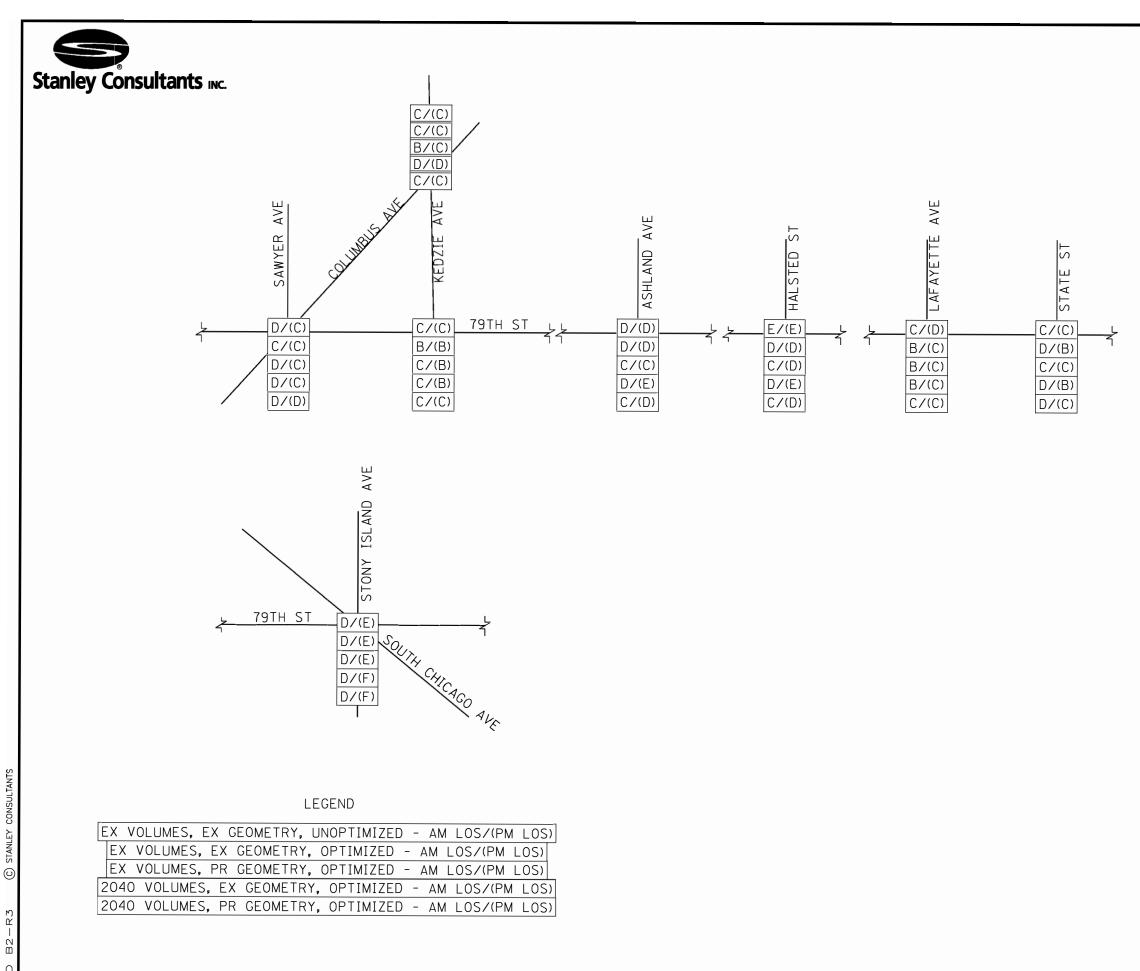


EXHIBIT N – LOS Exhibit



INTERSECTION LEVEL OF SERVICE 79TH STREET

CHICAGO TRANSIT AUTHORITY CHICAGO DEPARTMENT OF TRANSPORATION

EXHIBIT N

